

### First Christian Church in Hinton celebrates 100th anniversary

### **Lisa Abshire**

HINTON W.Va. (Hinton News) - The First Christian Church of Hinton is preparing to celebrate a milestone anniversary. On Oct. 13, 1923, the cornerstone was laid to begin construction at the site of the current church on 7th Avenue and Temple Street. Townspeople, along with the congregation, gathered for the initial event.

First Christian Church was organized in 1895 by Minister W.W. Smith. The congregation had previously bought a lot on the south side of Ballengee Street between 4th and 5th Avenue and built a meeting house. The building quickly became too small making a new building necessary. The trustees announced on April 11, 1922, that a corner lot had been purchased from Susan H. Tyler on 7th Avenue and Temple Street. Plans were drawn up, and Martin Brothers Contractors were hired to construct the new building.

The old building on the lot had to first be torn down, and then the work of excavating for the church building began on Oct. 7, 1922.

On June 13, 1923, a campaign was started to raise \$10,000 to carry forward the work of the new church. stone was laid, \$19,000 was raised to finance the \$40,000 church building. On that Saturday, Oct. 13, 1923, people gathered to lay the cornerstone of the build- church was completed on







A banner detailing the upcoming celebration. Photo by Rebecca Stalnaker

A list of church services. Photo by Rebecca Stalnaker

**FIRST CHRISTIAN CHURCH** 

\* WELCOME \*



By the time the corner- A front view of First Christian Church. Photo by Re- The sign above the doorway to the church. Photo by becca Stalnaker

from the bed of a truck.

The basement of the three services held there.

complete and open, with were added, keeping the bal- Sept. 22, 2022, Gary Adkins a.m. and last throughout the ance. Despite the hardships passed away, and the church day. In attendance will be During the 50s, First faced throughout the years, is currently seeking a full- previous ministers. Services ing. The late Augusta John- March 16, 1924, and the Christian Church struggled the church has preserved. time minister. A celebration will include special singing, son Ratliff was on record as church began meeting there. as times changed, and jobs The church maintained will be held on Oct. 15, 2023, and lunch will follow the having recalled the event at On Sunday, Feb. 21, 1926, were harder to find. As some the same pastor from 1992- to mark the 100th anniver- service.

which she played the organ the main auditorium was families had to leave, others 2022. Unfortunately, on sary. Services begin at 9:30

**Rebecca Stalnaker** 

# **Ziplining through fall colors at Pipestem**

PIPESTEM, Pipestem State Park.

Pipestem Adventures tem. offers the state's pre-

(Hinton News) - Late West Virginia is an with rich colors of red, or by phone, use the September through the adventurer's dream – orange and vellow, code ZIP15 to receive end of October is the especially in the fall West Virginia's beauti- a 15% discount until perfect time to expe- when the weather is ful vistas also provide the end of the season. rience peak fall colors cooler and the leaves the perfect opportu- The zipline is open daiin West Virginia. The have changed colors. nity for photography. ly, with the exceptions best way to experience Imagine flying high The platforms along of Wednesdays and the fall foliage -- better at 300 feet above the the zipline route are Thursdays. than a scenic drive or a Bluestone Gorge River the ideal locations to hike in the mountains at speeds up to 50 MPH capture iconic photos Pipestem Peaks Zipline -- is a zipline tour at as you zipline through of West Virginia in the Tours at www.pipesthe treetops at Pipes- fall.

W.Va. ing zipline in southern As the forests explode ing reservations online

The zipline at Pipe- Zipline tours require The State of West stem remains open advance reservations, mier ziplining expe- Virginia recently re- until October 29th, which can be booked rience with Pipestem leased its Fall Foliage and Pipestem Adven- by calling 1-833-WV-Peaks Zipline Tours. map, which forecasts tures is offering a spe- Parks (1-833-987-2757) This impressively ex- the changing leaf col- cial discount for Fall or visiting wvstatetensive and high-fly- oring across the state. zipliners. When mak- parks.com.

Learn more about temadventures.com.



**Pipestem in the fall** 

# **Better Care. Better You.**

Accepting New Patients. Walk-Ins Welcome!



### SUMMERS COUNTY **ARH RURAL HEALTH CLINIC**

arh.org

• Hrishi Patel, MD - Board Certified Internal Medicine • Nehal Patel, MD - Board Certified Family Medicine

115 Summers Hospital Road in Hinton, WV

### 304.466.2918

### more health. more care.

### HINTONNEWS.COM **VISIT US ONLINE OR CHECK US OUT ON FACEBOOK**

**SINCE 1877** © 2023 THE HINTON NEWS **PUBLISHED BY ECENT CORPORATION** 188 FOSTER ST, LEWISBURG, WV 24901

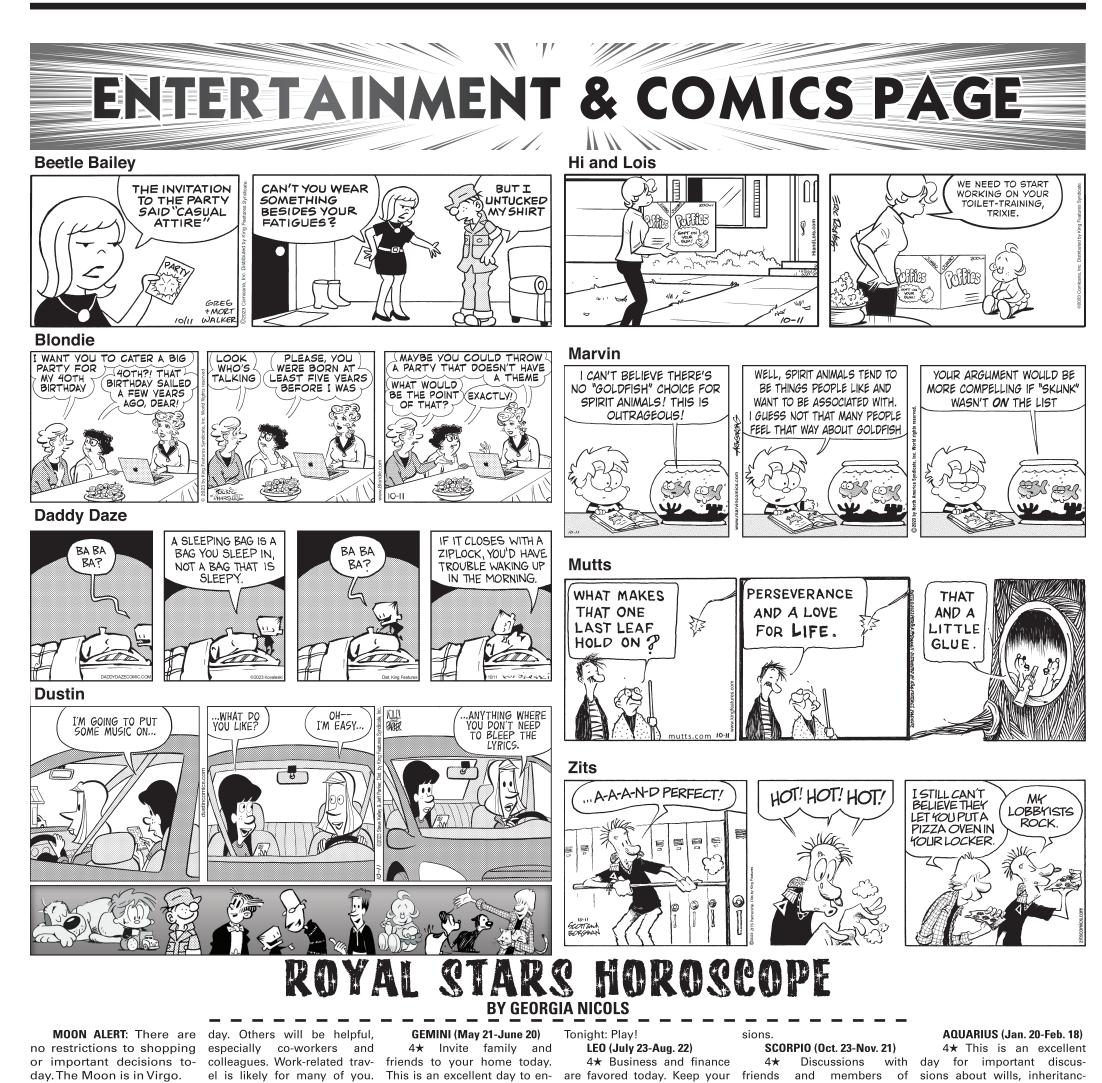


# ENTERTAINMENT

2

THE HINTON NEWS

Wednesday, October 11, 2023



HAPPY BIRTHDAY for Wednesday, Oct. 11, 2023:

You like to socialize. You're easygoing, friendly and wellliked. You are also ambitious. This is a year full of opportunities for you because it's the beginning of a new nine-year cycle, which means you can explore new avenues and open any door. Be courageous!

The Stars Show the Kind of Day You'll Have: 5-Dynamic; 4-Positive; 3-Average; 2-So-so; 1-Difficult

ARIES (March 21-April 19) 3★ This is a productive

43 Stance

44 Poetic

tion

50 Marches

in place

46 Dons

contrac-

ACROSS

1 Resort

4 Spanish

artist

8 June 6,

1944

Nevertheless, no matter what because people will be generous and warm to each other. (It makes a huge difference!) Tonight: Check your finances.

### TAURUS (April 20-May 20)

4★ This is the perfect day to meet friends for a long, enjoyable lunch or hang out with the gang at happy hour. Sports events and fun activities with kids will appeal to you. This is also a warm, fun-loving, romantic day -- a great date night! Tonight: Patience.

15

ROSSW

16

C

26 Present-

"carpe

diem'

email

27 Pesky

day

R

2 Fine

cottor

3 CEO's

aide

exer-

cisers

4 Avid

tertain. You also might have you do, this is a happy day, ambitious ideas related to redecorating or making your place look more attractive. Likewise, be open to exploring real-estate opportunities. Tonight: Work.

#### CANCER (June 21-July 22) 4★ Enjoy schmoozing with neighbors, siblings and relatives today. You're in an upbeat mood. You have big ideas. You feel hopeful and optimistic about something. People will listen to you because Venus is in your House of Communications, sweetening your words.

UPDATE

eyes open. If you're clever, you can boost your income today. You also have ambitious plans for the future, which could have a favorable impact on your assets. If shopping, you might spend big because you feel flush. Tonight: Get organized.

### VIRGO (Aug. 23-Sept. 22)

5★This is a strong day, be- 21) cause the Moon is in your sign, dancing beautifully with lucky Jupiter, making this a great day to make travel plans, or in fact, to get out of town if you can. You will enjoy studying and learning something new. Legal and medical matters are favored. Talk to people. Tonight: You're persuasive.

### LIBRA (Sept. 23-Oct. 22)

3★ This is a powerful time and Mercury are in your sign. Nevertheless, today you're happy to be low-key. You might prefer to work alone or behind you would like to be private in a luxurious way. "Bring it on!" Tonight: Maintain your posses-

groups will be positive today, mainly because you feel optimistic and upbeat. Since you feel so hopeful about your future, this is an excellent day to modify or change your goals for the future. When you expect the best, you often get it! Tonight: You're strong.

### SAGITTARIUS (Nov. 22-Dec.

4★ You're high-viz today, which is good news, because vou look attractive to others. You'll be able to talk your way into or out of anything. You might have exciting ideas that you want to introduce. If so, others will listen. Make your pitch! Tonight: Privacy.

#### CAPRICORN (Dec. 22-Jan 19)

4★ Do what you can to for you, because both the Sun break free from your daily routine today. You want adventure! If you can travel, then do so. At least go someplace you've never been before today, even the scenes. Most especially, if it's just for coffee or lunch. Check out a new neighborhood. Visit a new store. Talk to people. Tonight: Lead the way.

es, shared property and how to divide or share something. All parties will be satisfied; however, you in particular will come out with a big smile on your face. It's a good day to ask for a loan or a mortgage. Tonight: You're ambitious.

### PISCES (Feb. 19-March 20)

4★ Enjoy schmoozing with others today -- friends, partners and even members of the general public -- because you're happy to see people. You feel warm and friendly to others, and they will respond in kind. You might enjoy philosophical or religious discussion with someone. Tonight: Explore!


#### **BORN TODAY**

Actor Matt Bomer (1977), actress Emily Deschanel (1976), actress Jane Krakowski (1968) \* \* \*

Find more Georgia Nicols horoscopes at georgianicols.

(c) 2023 by King Features Syndicate Inc.

5	SUDOKU PUZZLE																		
King	King Classic Sudoku       Fill in the grid so that every row every column and every																		
9   8   5   4   1   row, every column, and ever 3x3 grid contains the digits										gits									
	3	1	9							1 through 9. That means that no number is repeated in any row, column, or box.									
	7			1	3		8	5		(Today's Answers Next Wednesday)									
3					4		1		, Inc.	Answer To Last									
		9		3		2	5		Syndicate,	И 5	Vea 4	<b>Ine</b> 9	esd 7	$\frac{ay}{1}$	's . 3	<b>Ри</b> 6	<i>zz</i> 8	<i>le:</i>	
8	2			7						1	6	3	4	8	2	9	7	5	
			1	8	9				Features	8 3	2 5	7	9 1	5 9	6 4	3 8	4	1 7	JC.
			-	0	9					6	8	4	5	3	7	2	1	9	licate, I
2	1			4				6	King	9	7	1	6	2	8	4	5	3	tres Synt
					0		7	Λ	02023	4	9	6	3	7	5	1	2	8	ng Featu
					2		1	4	©2(	7 2	1 3	8 5	2 8	6 4	9 1	5 7	3 9	4 6	2023 Kii
Diffic	ulty: 7	***						10/11			ulty:		0	4	I	1	9	10/4	©2



# LOCAL NEWS

3

# HINTON RAL ROAD DAY A West Virginia Tradition FRIDAY, OCTOBER 13TH - SUNDAY, OCTOBER 15TH, 2023

# Prepare for fun at the 2023 Hinton Railroad Days

HINTON W.Va. (Hin- residents. ton News) - A big celthis the story, but you don't face painting and inthis festival, where the items." streets come alive with

ebration is about to "This year's event is the Railroad Museum, day shopping with gifts hours from Charleston, used to be), with free get underway in Hin- shaping up to be our the ton, West Virginia, as best and biggest, taking gan-Murrell House, and creative, while helping tington. If you prefer to transport guests around the town celebrates its up nearly all of Hinton's the Veterans Museum— support local creators as ride the rails, Amtrak's town. It's all happening 150th birthday during historic downtown. We open for tours. year's Railroad have something for ev-Days festival Oct. 13-15. eryone-three days of ferings from more than their vote for the hotly in Hinton, arriving at New River Gorge Na-Hinton is rich in his- music on two different a dozen food trucks and tory, with the railroad stages, a car show, fire- groups, and there will tiest Pet. With over 40 6:06 PM. playing a large part in works, a kid zone with also be a beer garden. need to be a railroad en- flatables, and vendors craftspeople will have thusiast to have fun at selling a large variety of booths selling home- can be part of the fun Church, under the Tech- you won't want to miss.

buffs, with all three of the perfect opportuni- ton is less than an hour Beech Run Road (where

Foodies can sample of-

well.

contestants, the compe-Over 100 artisans and tition should be fierce.

made jewelry, cloth- now that the leaves are nology Center, Life- For more information, There's even some- ing, soaps, decor, foods, changing colors and the line Church, Summers call Hinton City Hall at visitors, vendors, and thing for the history quilts, and more. This is drive is so pretty. Hin- County High School, and 304-466-3255.

Said Mayor Jack Scott, the town's museums— ty to get a start on holi- from Lewisburg, 1 <sup>1</sup>/<sub>2</sub> the Sweet Rose Motel Campbell-Flanna- that are personal and or 2 1/2 hours from Hun- shuttles available to Cardinal Line has Fri- in Hinton, where the Animal lovers can cast day and Sunday service rivers converge, and the sought-after title of Pret- 11 AM and departing at tional Park begins.

Celebrate 150 years Parking will be avail- of railroad history with able at a variety of lots, community, food, music, Even getting to Hinton including First Baptist and fun. This is a party

# **Railroad Days 2023 schedule of events**

FRIDAY, OCTOBER 13 10:00 AM - 6:00 PM Vendors and Kids Zone 14 11:30 AM - 9:00 PM Music at Main Stage 11:30 AM Corey Lee Car Show McQuade 1:30 PM The Boatmen Birthday 3:30 PM O.Y.B. 5:30 PM Redline Band 7:30 PM Hair Supply 12:00 PM - 4:00 PM Music at Rivertown Stage 12:00 PM Aristotle Jones

1:00 PM Clinton Scott

2:00 PM Matt Deal

3:00 PM Randy Gilkey SATURDAY, OCTOBER & The Bringdowns

10:00 AM - 6:00 PM Vendors, Kids Zone, & sic at Rivertown Stage

12:00 PM Hinton 150th Celebration ence (Memorial Building) 11:30 AM - 9:00 PM Music at Main Stage 11:30 AM Andrew Ad-

kins 1:30 PM Alabaster Boxer

3:30 PM The Carpen- Vendors and Kids Zone ter Ants

5:30 PM Matt Mullins Music at Main Stage

7:30 PM Jonben Slate 12:00 PM - 4:00 PM Mu-

12:00 PM Ginger Wixx 1:30 PM Chloe Flor-

3:00 PM Briana Atwell 5:30 PM The Mills Bros.

7:30 PM Whiskey & Wine

SUNDAY, OCTOBER 15 10:00 AM - 4:00 PM 11:30 AM - 4:00 PM


String Band 1:00 PM The Para- sic at Rivertown Stage chute Brigade

11:30 AM Long Point & The Do-Gooders 12:00 PM - 4:00 PM Mu-

12:00 PM Corey Lee hearts

2:30 PM Aaron Beam McQuade 1:30 PM Jonah Carden

3:00 PM Drew Shin-



# War Ridge Free Will **Baptist Church Revival**

(Hinton News) - The War Thursday evening will Stone on Friday, Charlie Ridge Free Will Baptist be Pastor Earl Brewer, Hughes on Saturday and Church in Wayside will Pastor Charles Swin- Thursday's music is vet be holding a revival each ey on Friday and Pastor to be announced. For adevening starting Wednes- Charlie Brown on Satur- ditional information call day, Oct. 11 at 7 p.m. and day. Special music will Pastor Keith Fox at 304continuing through Sat- be provided each night 445-1522. All are invited urday, Oct. 14. The evan- with Pastor Earl Brew- to attend.

WAR RIDGE W.Va. gelist for Wednesday and er on Wednesday, Dale



ASSIC HITS HINTON · PRINCETON · BECKLEY





Nightly, Weekly, And Even Monthly Rates! Come and stay with us overnight or for an extended visit. Whether you are on business or have chosen Hinton as your vacation hub, make our warm, bright, comfortably appointed studios and helpful\_ staff your home and hub for the duration, long or short. Call For Reservation & Information!

211 3rd Avenue, Hinton • Threeriversstudios.us

# LOCAL NEWS

Wednesday, October 11, 2023

### A Peek into Summers County's Past: Early photo of Marie Store



### Photo provided by William Jones via Tim Halloran.

### **Rebecca Stalnaker** and William Jones

4

News) - It is time for another edition of a Peek into Summers County's Past. Every week, local history month or so ago to ask for collector William Jones discusses items from his collection and their historical significance. In this edition, Jones is talking about High School. The other was a store in the Marie area.

Jones began by saying, "This week's story has an interesting twist to it. The store seen in this early act date of this photo, but photograph still stands in since the store was built in Marie, West Virginia. This 1898 and its subject matphoto was recently mailed to me by retired Kanawha County Magistrate Judge is more than likely one of, Tim Halloran. He is a direct relative of the Halloran family. Mr. Halloran had seen my piece about dairies in Summers County and was built onto the right of contacted my friend and it during the same period. editor of The Hinton News, Rebecca Stalnaker, to find a tice of 'storekeepers' of the way of contacting me."

this year; we had a love- like Marie to add living

ly chat and intend to meet one day. He told me about MARIE W.Va. (Hinton his family's connections to Summers County and the Halloran's Dairy. He called me a second time a my address, he had some things he wanted to mail years.' me. One thing was a 1907 or o8 class photo of Hinton this great early photo of the store in Marie, West Virginia.

"I am not sure of the exter, it must be from the first part of the 1900s. It if not the oldest photos in existence of this structure in Summers County. The store itself has a home that That was a common practime who were in operation "He called me in May of in a relatively secluded area

building.

this article I found this and would work on restor- land purchased the propquote that explains who ing the store building in be- erty. They further restored owned the store in its ear- tween jobs. The Marie Mer- the structure and they too ly days in the West Virginia cantile opened sometime opened an antique store Archives. The following is a in the early 2000s. When that was almost a museum quote taken from the His- the Osbournes closed it of sorts called Emma Jean's tory of Marie Community they had what has to be my General Store. It was like prepared by W.T. Maddy all-time favorite event in walking back into a store in 1925 'The first store at 2002. An onsite outdoor from the 1890s and Emma Marie was owned by Rob- auction under a tent. Sit- Jean, who has since passed ert Miller. A room in W.A. ting outside and drinking away, was quite the peo-Goode's home was used, coffee while holding my bid ple person. That added an and in 1898, Mr. Miller card in the air to try to win extra element of charm to sold to Young and Company and they erected the collection has always been It was sometime around store building that is being my favorite way of spend- 2009 or 2010 I recall going used now. Later, the style of the firm was changed to W.A. Barger and Company, I purchased the antique at the store. We took his then to C.N. Vass and Son, then to McNeer Brothers and then to E.J. Vass, the present owner who has been clerk or owner for 25

"Little is known of the also purchased the photo than what I just described until the time my father was working for David and Judy Osborne's construction company. They had bought the old store building and built their home to fashion or another. The ing this building from Mr. to news@hintonnews.com the right of the store with same is true with this piece. intentions of restoring it Mr. Halloran tracked me to open an antique store down because of the piece I complete with early items had written about the dairlike candy displays, antique ies in Summers County. My store scales and everything grandfather had purchased you could find in between the photo of the Halloran the two. He also carried the Delivery truck from an aucbasic staples so if you lived in the area you could just run to the Marie Mercantile

quarters onto their store to grab your basic needs. ing a cool fall morning.

of the bottles in my March 27 article. My grandfather before he sold it." tion that was associated with this building.

"Shortly thereafter a



RANCHANDFARMAUCTIONS.COM

man by the name of Chuck Johnson a few years ago. "Like I said, my father Johnson and his mother Roger says he is 'retired' "In doing research for was one of their contractors Emma Jean from Marythe next piece to add to my this already unique store. with my grandfather to a "It was at this sale that little fall festival with him brown liquor bottle from 1931 Model A sedan that he the West Virginia Liquor had just brought from his Company from Hinton house in Charleston. We that was featured as one took it out that day with my mother for one last hurrah

In conclusion, Jones stathistory of this store other of the dairy truck that he ed, "In keeping with the had driven when he used to tradition of the previous into Summers County's drive the delivery truck for two stores during the past Halloran's Dairy, which I nearly three decades, Roger used in my Aug. 15 article. Hicks, who had Old School Most everything in history Antiques in Forest Hill, a story from the area's hiscan be connected in some West Virginia started rent- tory should send an email

from dealing in antiques but still 'piddles' in the trade. He and his son Amos also 'tinkers' in the production of custom-made furniture as they had done in their previous business. Since its establishment 125 years ago this building has served the Marie community as a store in some fashion or another. Be it a general store supplying the locals with their everyday needs without having to go into town to Hinton. Or an antique store that resembles what a general store looked like back in the day. To now being the staging area for occasionally selling antiques and the showroom of sorts for the custom furniture that is being produced in Marie, West Virginia."

This brings us to the end of another edition of A Peek Past. Did you know about all of this information?

Anyone wishing to share



CALL **PAVING & PATCHING GRAVEL, STRIPING** TODAY



~ Get It While It's Hot! ~

### **Main Street Care** 304-466-6090


"A Small, Helpful Nursing Home" SUMMERS COUNTY HOSPITAL 3RD FLOOR

Now Accepting Private Pay & Medicaid Residents

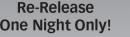
**Certified Nursing Assistant Applications Being Accepted!** 

FRI 7PM • SAT 4PM & 7PM • SUN 2PM • MON 7PM

The Nun II OCTOBER 13 - 16







THE HUNGER GAMES WED, OCT 18 7:00 P.M.



RITZWV.COM • (304)466-6684 • 211 BALLENGEE ST • HINTON, WV

### TIMED ONLINE ONLY **BIDDING ENDS:**

11/9/23 AT 3:00 PM EDT OPEN HOUSE: 10/29 | 2:00 - 4:00PM 2133 EADES MOUNTAIN RD SECOND CREEK, WV 24974

IN COOPERATION WITH WHITETAIL PROPERTIES REAL ESTATE, LLC JEREMY ALLEN, AGENT: 304.539.9123

RANCHANDFARMAUCTIONS.COM

# HINTON NEWS

WEB: hintonnews.com Postal Permit #USPS-246-180

Advertising Rep:

Tia Mattox

tia@wvdn.com

Circulation Manager:

Heather Felts

heather@wvdn.com

Please contact the

Hinton News Office

for subscription informa-

tion. #304-466-0005

**POSTMASTER:** Please send

change of address to

publication.

Published by ECENT CORPORATION 188 Foster Street, Lewisburg, WV 24901

Publisher: Scot Refsland, Ph.D. publisher@wvdn.com

Editor: Rebecca Stalnaker rebecca@wvdn.com

**Director of Operations:** Susan Smith-Linton susan@wvdn.com

### SUBSCRIBE TO THE HINTON NEWS!

**USPS Postal Delivery Rates** In-State Delivered Subscription (Annual) \$72.00 Out-of-State Delivered Subscription (Annual) \$75.00

**Call The Hinton News Office at** 304-466-0005 to Subscribe or subscribe online at hintonnews.com



To Reserve Ad Space Call 304.701.2360 Or Email sanya@wvdn.com



Hours Open Monday - Sunday 10:00 a.m. - 8:00 p.m. HC 78 BOX 6, Hinton, WV Call: 304-466-1700

### Come in for lunch or dinner

- Open Daily
- Lunch and dinner specials
- Desserts are made fresh



(304)466-6626

# 

	01-FORE			2806	BOER ED	91 ACRES AND 120 POLES MORRIS FORK	1,097.24	5113 5122	AMAYESING RENTALS LLC ANGOTTI JAYNE & ETALS	BLOCK Z 302 1/2 JAMES ROW 1 LOT 80X100	296.72 1,499.80
TICKE	TAXPAYER Γ NAME	LEGAL DESCRIPTION	TOTAL DUE	2852	BOWYER NEON M	1 LOT 100 X 100 NEW RIVER HILLS	212.48			BELLEPOINT GARDEN STREET	, ´
106	BOLTON BIRDINE	5.02 ACS SURVEY	161.84	3044	CALES JOHNNY W SR &	3 ACRES	51.74	5123	ANGOTTI JAYNE & ETALS	BLOCK H 40X80 PT LOTS 21-22 BELLEPOINT GARDEN ST	135.62
178	CEDAR BRANCH NATIVE	RED ROCK 5.7 A. NEW RIVER HILLS	336.60	3074	LISA M W/S CARRAWAY MARTHA SUE &	LAUREL CREEK 7 ACRES HUMP MOUNTAIN	123.92	5161	BAILEY CARLO BINION	REM OF LOTS 91,92,93,94,95,96 QUESS ADDN	63.74
301	LODGE INC DOLIN DAVID & HEATHER	SEC. C, LOT 14, CHEROKEE	88.86	3075	ENNIS GLENN JESSE CARTER DONALD &	HOUSE TRAILER LICK CREEK"SURF"	172.06	5162	BAILEY CAROL BINION	LOTS 73 THRU 80	63.74
	W/S	STRIP HT			GRETCHEN W/S	81 ACRES 55 POLES		5163	BAILEY CAROL BINION	QUESS ADDN LOTS 101 THRU 108	62.30
302	DOLIN DAVID A & HEATHER W/S	LOT B-14, CHEROKEE STRIP	118.12	3076	CARTER DONALD & GRETCHEN W/S	58 ACRES 105 POLES LICK CREEK "SURF"	144.20	5164	BAILEY DEBORAH SUSAN	QUESS ADDN 1 LOT 52 1/2	1,010.82
324 325	ELLIS WOODROW LEE ELLIS WOODROW LEE	7.4 A. BRADSHAW RUN 0.65 AC BRADSHAW RUN	118.26 73.70	3130 3131	COX LARRY "LIFE" ETALS COX LARRY "LIFE" ETALS	1.5 ACRES, LITTLE MEADOWS 10 ACRES, LITTLE MEADOWS				CORNER AVIS	·
326	ELLIS WOODROW LEE	6.75 AC M/L	126.28	3160	CROOK DONNA GAYE	2 ACS& HOUSE(D.W-PP) MEADOW CREEK	754.22	5187		BLOCK E PART LOT 6 PEPPER BUILDING	531.30
327	ELLIS WOODROW LEE	BRADSHAW RUN 24 1/2 A. BRADSHAW RUN	270.94	3166		CONSD: 3/4 & 3/5 1AC &	299.94	5227	BINION CAROL	LOTS 85-90 QUESENBERRY ADDN	58.38
378	FRIENDS OF APPALACHIE, LTD	22.78 A STINKING LICK	420.22	3199	WELCH MICHAEL TODD DICK BILLY JOE JAMES	1AC16P (2ACS 16P) BLEAU PRO 1 ACRE	OP 158.94	5309	BUCKLAND RONALD E & LISA A W/S	PART 1 LOT-H.T. 50X80X50X75	52.82
427	H3 LLC	32 ACS FEE	318.14	3204	EARL & HOBERT RAY DICK HOBERT RAY	LAUREL CREEK 12 AC 22 POLES&R/W	268.32	5341	CALES JACOB CLARK	PART LOT 12 BLK 1	338.10
		NEW RIVER HILLS CERT N0#450004				LAUREL CREEK		5409	COLEMAN JEFFREY N &	2ND AVE BLOCK N LOT 66	376.82
428	HAGER PHILLIP DWAYNE	3.016 ACRES NEW RIVER HILLS	86.82	3235	DUNN CLARK E & KATHLEEN C W/S	1 LOT 2730 SQ. FT. MEADOW CREEK	85.28	5472	JESSICA COLEMAN "LIFE"	TAYLOR STREET1 LOT 17 UPPER HINTON	3,583.44
726	MULLINS CHARLES & MULLINS SETH S	LOT 5, SEC.G, HOLLY GROVE S/D	210.66	3251	ENGLAND MICHAEL S & DONNA C W/ S	20 ACRES LICK CREEK	215.16		D&M RECYCLING INCORPORATED		
736	NEEDHAM BARRY W	5.008 ACS.	557.94	3266	EVERETT HELEN MEIER	CONSD: 32/29 & 32/30	110.94	5504	DENT DAVID D & JENNIFER W/S	1 LOT 50 X 150 TEMPLE ST.	419.46
737	NEEDHAM BARRY W	TOWER HILL TOWER HILL	149.44	3280	FITZMAURICE SENA LOUISE		414.84	5553	ELWOOD JOHN & BETTY "LIFE" JACK & ETALS	BLOCK K LOT PT 12 6TH AVE	286.82
764	PECK RICHARD &	2 AC 69 A. KISSINGERS RUN	714.16		& JOHN HURT (ANN C TRUSTEES)	LAUREL CREEK		5554	ELWOOD JOHN K & BETTY	BLOCK Z	295.46
	STEWART MCDOUG			3281	FITZMAURICE SENA LOUISE & JOHN HURT	7 ACRES LAUREL CREEK	100.02	5574	"LIFE" JACK & ETALS EVP LLC		1,036.16
799	REDMAN MICHAEL W & JAMES S	LOT 7, SEC. H, HOLLY GROVE S/D	142.38		(ANN C TRUSTEES)			5701	GORE DENNIS &	STORE ON TRIANGLE LOT 1 LOT UPPER HINTON	328.82
800	REDMAN MICHAEL W & JAMES S	LOT 8, SEC. H, HOLLY GROVE S/D	98.94	3282	FITZMAURICE SENA LOUISE & JOHN HURT	8 AC LAUREL CREEK	106.10	5715	RUDOLPH W/S GORE RUDOLPH R &	LOT 30 X 60 PART OF LOT 23	225.44
829	RICHMOND RODNEY D & WILMA L W/S	2 A. GREENBRIER RIVER HILL	LS 311.26	3294	(ANN C TRUSTEES) FLESHMAN DARLENE	0.64 ACRES	277.32		DANIELLE W/S	111 MAIN STREET	
839	ROE HERMAN JR &	LOT 9 SEC C	65.82			LICK CREEK		5718	GRANT LINDA & HARVEY SHIRLEY W/S	LOT 23 BLK 0 GREENBRIER FRONT	110.30
841	CHARLOTTE L W/S ROMANELLO ANTHONY &	CHEROKEE STRIP 10.5 A. FOREST HILL	133.16	3324	FRIAS GABINO	1.25 ACRES & MOBILE HOME HUMP MOUNTAIN	402.56	5719	GRANT LINDA & HARVEY SHIRLEY W/S	LOT 24 GREENBRIER FRONT BLOCK O	418.02
842	ET ALS ROMANELLO ANTHONY &	CONS: 7/44, 7/43, 7/45	591.12	3349	GRAHAM CHRISTOPHER J	100 ACRES NEW RIVER	580.36	5720	GRANT LINDA & HARVEY	LOTS 25-26 BLOCK O	184.86
	TOMMI LYNN W/S	& 7/46.1	449.72	3418 3420	GWINN JUDY GWINN KENNETH &	1.145 ACS M/L 1.18 ACRES	344.46 351.66	5726	SHIRLEY W/S GREEN MARCIA	GARAGE BLOCK Z PART OF LOT 3	166.94
843	ROMANELLO ANTHONY & TOMMI LYNN W/S	2 DWELLINGS			CRYSTAL W/	HUMP MOUNTAIN		5747	GUNNOE KATHERINE &	306 1/2 JAMES ROW PT LOT 3 & 4 ALL LOT 5 COMB	867.04
862	SAMMONS LAWRENCE & SHONDI & LESTER DOUGIE	.642 ACRE TOWER HILL	120.76	3463	HANNAH FAMILY TRUST	71 AC WALLOW HOLE MOUNTAIN	832.26	5751	RICHARD H W/S GUNNOE RICHARD M	AC E PT LTS 8 & 9, LOTS 10-13	1,910.10
932	STE ESPRIT DE CORPS LLC	CONSD: 12/18 & 12/20	205.42	3464	HANNAH FAMILY TRUST	78 ACRES WALLOW HOLE MOUNTAIN	469.66			LOTS 5,6,7,8 & STRIP	·
946	STONE VICTORIA	2AC & LOT LOT 3, SEC. E,	177.14	3483	HARRAH JOHN	2 ACRES	72.88	5786	HARTWELL THOMAS LYNN	BLOCK Y LOTS 2-3 BALLENGEE ST	278.78
947	STONE VICTORIA	CHEROKEE STRIP LOT 4, SEC. E, CHEROKEE	71.06	3614	KENNEDY JEREMIAH	HUMP MOUNTAIN 2.598 ACRES	294.70	5787	HARVEY ERIC M & SANDRA R & ULRICH AUDRA J W/S		47.48
950	SWANSON BETTY	STRIP LOT 8 APPROX 10.84 A	140.02			SURVEY C-90A		5800	HEATH MARION H	FOX & MCCOLL ADDN (H.T.) LOT A	111.54
	WALTHALL	BRADSHAW RUN		3709	LILLY GLENN &	1 ACRE	96.32	5801	HEATH MARION H	THOMPSON HILL LOT B	631.82
1036	WALLS RICHARD D & MICHELLE W/S	57.29 ACRES WHEEL RUN	584.77	3710	JOANN W/S LILLY GLENN D & JOANN C &		768.36	5851	HUME GEORGE R & SUE B	THOMPSON HILL BLOCK X PART OF LOT 4	565.92
Total F	r 01-FOREST HILL	NINDLED	6,843.55	3719	AMANDA L POWER W/S LINGO LISA M	LITTLE MEADOWS 19.46 ACRES "SURF"	709.12			BALLENGEE ST	
	02-GREE TAXPAYER	NBRIER LEGAL	TOTAL	3732	LORTON BERTHA & J C "ESTATE"	1 ACRE 80 POLES MEADOW CREEK	66.82	5860	ISNER DAVID WESLEY & KIMBERLY B W/S	BLOCK C LOTS 1-2-3	67.66
TICKE 1329	<b>F NAME</b> #44 SUNSHINE PROPERTIES	<b>DESCRIPTION</b> 1/2 LOT GBR. RIVER HILLS	<b>DUE</b> 158.94	3733	LORTON BERTHA & J C	120 POLES	60.76	5861	ISNER DAVID WESLEY & KIMBERLY	BLOCK 6 LOT 3 10TH AVE	98.14
	LLC	86.5X25		3735	"ESTATE" LOUDERMILK LAWRENCE &	LITTLE MEADOWS 13 ACRES AND 112 POLES	186.82	5862		BLOCK P LOT 5	583.22
1334 1350	ADKINS BRANDON M ADKINS JACKIE JOE	6 A. M/L. TUG CREEK CONSD: 10/11.1 & 10/12.1	150.26 297.32	3736	ROSELEE W/S LOUDERMILK LAWRENCE &	NEW RIVER HILLS	58.00	5863	J&D PROPERTIES LLC	TEMPLE ST 516 TEMPLE BLOCK P LOT 6	593.92
1362	ADKINS SHAWN & FOX	1LOT & STRIP& H.T. 6.62 ACRE NEW RIVER HILLS	485.32		ROSELEE W/S	HUMP MOUNTAIN		5864	J&D PROPERTIES LLC	522 TEMPLE STREET BLOCK P P/O LOTS 10-11-12	555.20
	CANDICE			3740	LOWERY JAMES T & BEA A W/S	14 ACRES KEENEYS KNOB	379.74	5865	J&D PROPERTIES LLC	312 6TH AVE 1/2 OF 14 MIDDLE HINTON	328.82
1427 1524	BENNETT ORA FLORENCE CISCO PEGGY	150X235, BIG CREEK 3 ISLANDS NEAR MOUTH	216.32 175.50	3769 3785		2 ACRES & 81 POLES 2.12 ACRES	381.16 609.86			112 MAIN SOCCER HOUSE	
1537	COLLINS YVONNE	OF WOLF CREEK 2 A. FOREST HILL ROAD	499.94		& MARY J W/S	LICK CREEK		5912	KEATON HARRY LEE & REGINA W/S	STRIP, CEDAR AVENUE 92.62X4'8 1/2''X98X4'8 1/2''	51.60
1550	CORNERSTONE FAMILY SERV OF WV GREENBRIER	15.15 ACRES "PLAT 55-358" GREENBRIER RIVER	285.00	3811	MCKINNEY DAVID	1.97 ACS M/L LAUREL CREEK	99.76	5979	LILLY EDWARD	822 TEMPLE BLK 4 LOT PO 6	119.58
	CEMETERY			3822	MEADOWS ANNE J	1 LOT 118 X 103 MEADOW CREEK	94.96	6017	LITTLEJOHN MICHAEL T	BLOCK 4 PART OF LOTS 11-12	74.26
1567 1603	COX GARNET DARRAH JAN	38 1/2 A. NEW RIVER HILLS 2.48 A. NEW RIVER HILLS	656.64 170.52	3874	MILLER JEFFREY P & PAMELA G W/S	HUMP MT 8.83 ACRES SURVEY C-58C	170.26	6034	LORENZ JOEL	FRONT STREET & BALLENGEE BLOCK F P/O LOT 7	483.32
1662 1674	FOX DAVID J G B P ACQUISITION INC	67.5 ACRES NEW RIVER HILLS 2.34 ACRES NEAR	5 420.76 118.12	3944	MYERS ROBERT W & BUFFY	60.61 ACRES	1,075.16	6055	MANN AMY R	SUMMERS ST 1 LOT 50X50	114.22
	GREENBRIER CEMETERY	GREENBRIER CEMETERY		3945	MYERS ROBERT W & BUFFY M W/S	14.90 ACRES	176.72		MANSFIELD JOHNNY WAYNE	SUMMERS ST	
1819	HOLLAND THOMAS C & TERESA W/S	2 A. BIG CREEK	209.84	3946	MYERS ROBERT W & BUFFY M W/S	25.6 ACRES	293.56	6067	MANSFIELD JOHNNY WAYNE	ROAD & 10' RIGHT OF WAY CAR	1,056.14 Lot
1959 2009	MARTIN VANESSA MEADOWS ICIE VIOLET	80 P. GOOSE NECK TURN 5.5 A. LITTLE WOLF CREEK	65.00 107.90	3947	MYERS ROBERT W &	40 ACRES	451.40	6082 6111	MARTIN VANESSA MAXWELL SHANNON J	5 A. GOOSE NECK TURN 0.16 ACRE WEST END	411.00 244.18
	"LIFE" ETAL			3948	BUFFY M W/S MYERS ROBERT W &	6.75 ACS M/L	131.08	6115	MCBRIDE ERICA M	69.5 X 136 BLOCK H LOTS 3-4	444.60
2010	MEADOWS ICIE VIOLET "LIFE" ETAL	9 ACRES LITTLE WOLF CREEP D94 PG 159		3973	BUFFY M W/S NORTHERN DUSTIN L	1/10 OF AN ACRE	354.70			MILLER AVE	
2015	MEADOWS MICHAEL WAYNE II & YOLANDA SUE	1 ACRE LITTLE WOLF CREEK HOUSE TRAILER	78.12			LAUREL CREEK		6116	MCBRIDE WILLIAM JAY & KATHY L W/S	BLOCK F LOTS 15-16 MILLER AVE	576.40
2060		36 ACS 80 POLES COAL ONLY	46.54	3980	OHIO VALLEY UNIVERSITY INC	14 ACS COAL ONLY	46.54	6122	MCGUIRE DENNIS R	BLOCK 2 P/O LOTS 5-6 4TH AVE	73.02
2061	OHIO VALLEY UNIVERSITY	13 ACS 84 POLES	46.54	3981	OHIO VALLEY UNIVERSITY INC	17 ACRES COAL ONLY	46.54	6123	MCGUIRE DENNIS R	LOT 11 JAMES STREET	401.96
2062	INC OHIO VALLEY UNIVERSITY	COAL ONLY 2 ACS 40 POLES	46.54	3982	OHIO VALLEY	66.5 ACRES	47.90	6125	MCGUIRE SARAH	PART LOTS 7-8 BLK X 4TH AVE	194.94
2063	INC OHIO VALLEY UNIVERSITY	COAL ONLY 10 ACS 48 POLES	46.54	3983	UNIVERSITY INC OHIO VALLEY	COAL ONLY 1 ACRE	46.54	6143	MEADOR DONALD	LOT 76 FAYETTE ST	106.38
	INC	COAL ONLY		3984	UNIVERSITY INC OHIO VALLEY	COAL ONLY 27 ACS 120 POLES	46.54	6155	MEADOR DONALD & PAT W/S	1 LOT (GREENBRIER FRONT)	806.90
2064	INC	10 ACS 48 POLES COAL ONLY	46.54	4002	UNIVERSITY INC PATTERSON CLYDE W	COAL ONLY 2.50 ACRES LAUREL CREEK	344.60	6159	MEADOR DONALD & PATRICIA W/S	PART LOT 3-13TH AVE & TEMPLE ST.	56.96
2065	OHIO VALLEY UNIVERSITY INC	24 ACS 30 POLES COAL ONLY	46.54			363 SOURWOOD MOUNTAIN R	OAD	6163	MEADOR DONALD & PATRICIA W/S	BLOCK R PART OF LOT 7 3RD AVE	811.02
2066	OHIO VALLEY UNIVERSITY INC	9 AC 10 POLES COAL ONLY	46.54	4078	REDDEN BASIL & KRISTA ETALS	1 ACRE LITTLE MEADOWS "FEE"	292.48	6165	MEADOR DONALD K	PART OF LOT MAIN ST 24X125	474.04
2067	OHIO VALLEY UNIVERSITY	9 ACS 10 POLES	46.54	4127	RICHMOND JOHN A (EST. "FEE")	298.14 ACRES M/L NEW RIVER HILLS	2,591.56	6170	MEADOR DONALD K &	PART LOT 79	323.48
2068	INC OHIO VALLEY UNIVERSITY		46.54	4130 4156	RICHMOND JOSEPH H RICHMOND RUTH CAROL	CONSD: 3/26,27,28,29,29.1,25 112 ACRES 1 HSE	418.94 752.60	6233	PATRICIA A W/S MITCHELL EUGNE H III &	MAIN ST 1 LOT	250.16
2069	INC OHIO VALLEY UNIVERSITY	COAL ONLY 22 ACS 80 POLES	46.54	4130	STIFFLER STEPHANIE &	LAUREL CREEK	548.64	6246	ROOKSTOOL JENNIFER L W/S MONTI ANDREW S	UNION ST BLOCK J LOT 2	515.24
2070	INC	COAL ONLY			TONY W/S	1/2 ACRE APPROX. MEADOW CREEK		6314	NEELY NANCY	406 SUMMERS STREET BLK F LOT 10	53.44
	INC	5 AC 40 POLES COAL ONLY	46.54	4419	STIFFLER TROY & STEPHANIE & ELLISON	1 LOT SURFACE MEADOW CK	414.70			SUMMERS ST	
2086	PARKER DONALD JR & PATRICIA W/S	CONSD: 4/52.9 & 7/59.34 352.21 ACS& MINERALS	2,758.72	4420	LORI W/S		00 11	6372	PACK ARTHUR EST	PART LOT UPPER HINTON	83.72
2099	PEGRAM DOROTHY M & ROSCOE MCVE	1/2 OF LOT 3, LOT 5, LOT 4 GBR. RIVER	189.44	4420	STIFFLER TROY D	1 LOT, MEADOW CREEK	88.44	6373	PACK CHRIS & JUANITA MCCRAY W/S	BLOCK X LOT 9 50 X 140 BALLENGEE ST	90.74
2100	PEGRAM RUSSELL L &	LOTS 1-2 & 1/2 OF 3	224.20	4421	STODDARD ALBERT H JR & IREDA MAE W/S	131.7 ACRES, NEW RIVER HILLS	722.40	6392	PARKER ROBERT &	1 LOT 155	226.26
2121	DOROTHY PRINCE JOSEPH &	GREENBRIER RIVER BIG CAVE HOLLOW	245.14	4423 4425	STONE BARBARA K STONE JAMES O &	6.01 ACRES MEADOW CREEK TRACT 6, 6,740 SQ. FT.	393.42 78.12	6406	GLENNA W/S PEDEN OLIVIA	RIVERVIEW 1 STRIP ACROSS FROM	111.54
2164	CHRISTINA W/S	8 ACRES 75 ACRES M/L	1,491.18		BARBARA KAY W/S	MEADOW CK		6407	PEDEN OLIVIA	LOTS 8-9 RIVERSIDE DRIVE BLOCK D LOTS 8-9	635.12
2282	ROLLINGS CHRISTOPHER &	POWLEYS CREEK		4426	STONE JAMES O & BARBARA KAY	7.81 ACRES OR 10 ACRES M/L HUMP MTN.(BASEMENT & OUT		6422	PERRINE WILLIAM H &	CENTRAL AVE PART LOT 25 MAIN STREET	524.52
	COLSON REYNA W/S				STOWERS GREGORY P	13.51 ACRES NEW RIVER HILLS	157.58		SHIRLEY R W/S	9077 SQUARE FEET	
2358	COLSON REYNA W/S STONE D MELINDA & BILLINGS ANN	LOT 2 WIGGINS S/D	114.50	4432				6440	PITZER CHARLES HOWARD	BLOCK 8 P/O LOT 11	333.38
2000	COLSON REYNA W/S STONE D MELINDA &		227.36	4432 4433	STOWERS GREGORY P	3.81 ACRES	85.00		JR & MELISSA DAWN W/S	11TH AVE	
2359	COLSON REYNA W/S STONE D MELINDA & BILLINGS ANN WARD RANDALL "LIFE" DRESSLER STEPHANIE WARD RONNIE LEE JR	LOT 2 WIGGINS S/D CONS: 1/13 & 2/15 17 ACRES 5 A. 102 P. GBR. RIVER HILLS	227.36 87.08		STOWERS GREGORY P STOWERS GREGORY P	LAUREL CREEK 24.449 ACRES	85.00 285.28	6441			79.62
2359 2377	COLSON REYNA W/S STONE D MELINDA & BILLINGS ANN WARD RANDALL "LIFE" DRESSLER STEPHANIE WARD RONNIE LEE JR WHEELER HAROLD J & SHERRI W/S	LOT 2 WIGGINS S/D CONS: 1/13 & 2/15 17 ACRES 5 A. 102 P. GBR. RIVER HILLS 6.11 ACRES ELK KNOB	227.36 87.08 424.46	4433		LAUREL CREEK		6441 6477	PITZER CHARLES HOWARD JR & MELISSA DAWN W/S PULLEN DAVID DUANE	11TH AVE LOT 25' X 50' P/O LOT 12 LOT 6 QUESENBERRY FARM	344.70
2359	COLSON REYNA W/S STONE D MELINDA & BILLINGS ANN WARD RANDALL "LIFE" DRESSLER STEPHANIE WARD RONNIE LEE JR WHEELER HAROLD J &	LOT 2 WIGGINS S/D CONS: 1/13 & 2/15 17 ACRES 5 A. 102 P. GBR. RIVER HILLS 6.11 ACRES ELK KNOB 9.217 ACRES M/L	227.36 87.08	4433 4434	STOWERS GREGORY P STROMSKE DAVID M THOMAS ADAM W &	LAUREL CREEK 24.449 ACRES LAUREL CREEK	285.28	6441	PITZER CHARLES HOWARD JR & MELISSA DAWN W/S	11TH AVE LOT 25' X 50' P/O LOT 12 LOT 6 QUESENBERRY FARM LOT 7 QUESENBERRY FARM 1/2 ACRE	
2359 2377	COLSON REYNA W/S STONE D MELINDA & BILLINGS ANN WARD RANDALL "LIFE" DRESSLER STEPHANIE WARD RONNIE LEE JR WHEELER HAROLD J & SHERRI W/S WILLIAMS JAMES	LOT 2 WIGGINS S/D CONS: 1/13 & 2/15 17 ACRES 5 A. 102 P. GBR. RIVER HILLS 6.11 ACRES ELK KNOB 9.217 ACRES M/L NEAR NEW RIVER BRIDGE 1 ACRE	227.36 87.08 424.46	4433 4434 4437 4472 4537	STOWERS GREGORY P STROMSKE DAVID M THOMAS ADAM W & ELIZABETH A W/S VANDALL RICKY	LAUREL CREEK 24.449 ACRES LAUREL CREEK 12.67 ACRES M/L 2.21 ACRES 1.087 ACRES, LITTLE MEADOW	285.28 369.72 146.40 S 61.56	6441 6477 6478	PITZER CHARLES HOWARD JR & MELISSA DAWN W/S PULLEN DAVID DUANE PULLEN DAVID DUANE	11TH AVE LOT 25' X 50' P/O LOT 12 LOT 6 QUESENBERRY FARM LOT 7 QUESENBERRY FARM	344.70 116.90
2359 2377 2407 2408	COLSON REYNA W/S STONE D MELINDA & BILLINGS ANN WARD RANDALL "LIFE" DRESSLER STEPHANIE WARD RONNIE LEE JR WHEELER HAROLD J & SHERRI W/S WILLIAMS JAMES CLIFFORD JR & BRENDA SUE WILLIAMS MARK SHANE <b>02-GREENBRIER</b>	LOT 2 WIGGINS S/D CONS: 1/13 & 2/15 17 ACRES 5 A. 102 P. GBR. RIVER HILLS 6.11 ACRES ELK KNOB 9.217 ACRES M/L NEAR NEW RIVER BRIDGE 1 ACRE ZION MOUNTAIN	227.36 87.08 424.46 131.48	4433 4434 4437 4472	STOWERS GREGORY P STROMSKE DAVID M THOMAS ADAM W & ELIZABETH A W/S VANDALL RICKY VANDALL RICKY W WALKER DANA &	LAUREL CREEK 24.449 ACRES LAUREL CREEK 12.67 ACRES M/L 2.21 ACRES 1.087 ACRES, LITTLE MEADOW 1 LOT, 1800 SQ. FT. 7.937 ACS M/L	285.28 369.72 146.40	6441 6477 6478 6489 6503	PITZER CHARLES HOWARD JR & MELISSA DAWN W/S PULLEN DAVID DUANE PULLEN DAVID DUANE REAL ESTATE BIZ LLC REID WILLIAM S & PATRICIA A W/S	11TH AVE LOT 25' X 50' P/O LOT 12 LOT 6 QUESENBERRY FARM LOT 7 QUESENBERRY FARM 1/2 ACRE LOWER TOWN BLOCK I PART OF LOT 6 3RD AVE	344.70 116.90 56.96 287.44
2359 2377 2407 2408	COLSON REYNA W/S STONE D MELINDA & BILLINGS ANN WARD RANDALL "LIFE" DRESSLER STEPHANIE WARD RONNIE LEE JR WHEELER HAROLD J & SHERRI W/S WILLIAMS JAMES CLIFFORD JR & BRENDA SUE WILLIAMS MARK SHANE TO 20-GREENBRIER 03-GREEN	LOT 2 WIGGINS S/D CONS: 1/13 & 2/15 17 ACRES 5 A. 102 P. GBR. RIVER HILLS 6.11 ACRES ELK KNOB 9.217 ACRES M/L NEAR NEW RIVER BRIDGE 1 ACRE ZION MOUNTAIN	227.36 87.08 424.46 131.48 406.82 11,048.84	4433 4434 4437 4472 4537 4538	STOWERS GREGORY P STROMSKE DAVID M THOMAS ADAM W & ELIZABETH A W/S VANDALL RICKY VANDALL RICKY W WALKER DANA & CAROLYN W/S	LAUREL CREEK 24.449 ACRES LAUREL CREEK 12.67 ACRES M/L 2.21 ACRES 1.087 ACRES, LITTLE MEADOW 1 LOT, 1800 SQ. FT. 7.937 ACS M/L LITTLE MEADOWS	285.28 369.72 146.40 (S 61.56 57.14 132.34	6441 6477 6478 6489 6503 6544	PITZER CHARLES HOWARD JR & MELISSA DAWN W/S PULLEN DAVID DUANE PULLEN DAVID DUANE REAL ESTATE BIZ LLC REID WILLIAM S & PATRICIA A W/S ROGERS PAUL & TAMMY	11TH AVE LOT 25' X 50' P/O LOT 12 LOT 6 QUESENBERRY FARM LOT 7 QUESENBERRY FARM 1/2 ACRE LOWER TOWN BLOCK I PART OF LOT 6 3RD AVE 1 LOT SUMMERS ST	344.70 116.90 56.96 287.44 127.60
2359 2377 2407 2408 Total Fo	COLSON REYNA W/S STONE D MELINDA & BILLINGS ANN WARD RANDALL "LIFE" DRESSLER STEPHANIE WARD RONNIE LEE JR WHEELER HAROLD J & SHERRI W/S WILLIAMS JAMES CLIFFORD JR & BRENDA SUE WILLIAMS MARK SHANE TO 2-GREENBRIER 03-GREEN TAXPAYER T NAME	LOT 2 WIGGINS S/D CONS: 1/13 & 2/15 17 ACRES 5 A. 102 P. GBR. RIVER HILLS 6.11 ACRES ELK KNOB 9.217 ACRES M/L NEAR NEW RIVER BRIDGE 1 ACRE ZION MOUNTAIN SULPHUR LEGAL DESCRIPTION	227.36 87.08 424.46 131.48 406.82 11,048.84 TOTAL DUE	4433 4434 4437 4472 4537 4538 4559 4582	STOWERS GREGORY P STROMSKE DAVID M THOMAS ADAM W & ELIZABETH A W/S VANDALL RICKY VANDALL RICKY W WALKER DANA & CAROLYN W/S WARD CHARLES A & CAREY M	LAUREL CREEK 24.449 ACRES LAUREL CREEK 12.67 ACRES M/L 2.21 ACRES 1.087 ACRES, LITTLE MEADOW 1 LOT, 1800 SQ. FT. 7.937 ACS M/L LITTLE MEADOWS 0.99 ACS (SURVEY) LAUREL CREEK	285.28 369.72 146.40 'S 61.56 57.14 132.34 175.10	6441 6477 6478 6489 6503 6544 6595	PITZER CHARLES HOWARD JR & MELISSA DAWN W/S PULLEN DAVID DUANE PULLEN DAVID DUANE REAL ESTATE BIZ LLC REID WILLIAM S & PATRICIA A W/S	11TH AVE LOT 25' X 50' P/O LOT 12 LOT 6 QUESENBERRY FARM LOT 7 QUESENBERRY FARM 1/2 ACRE LOWER TOWN BLOCK I PART OF LOT 6 3RD AVE 1 LOT	344.70 116.90 56.96 287.44
2359 2377 2407 2408 Total F	COLSON REYNA W/S STONE D MELINDA & BILLINGS ANN WARD RANDALL "LIFE" DRESSLER STEPHANIE WARD RONNIE LEE JR WHEELER HAROLD J & SHERRI W/S WILLIAMS JAMES CLIFFORD JR & BRENDA SUE WILLIAMS MARK SHANE TO 2-GREENBRIER 03-GREEN TAXPAYER	LOT 2 WIGGINS S/D CONS: 1/13 & 2/15 17 ACRES 5 A. 102 P. GBR. RIVER HILLS 6.11 ACRES ELK KNOB 9.217 ACRES M/L NEAR NEW RIVER BRIDGE 1 ACRE ZION MOUNTAIN SULPHUR LEGAL DESCRIPTION 3 A 110 P NEW RICHMOND 2 A	227.36 87.08 424.46 131.48 406.82 11,048.84 TOTAL	4433 4434 4437 4472 4537 4538 4559 4582 4634	STOWERS GREGORY P STROMSKE DAVID M THOMAS ADAM W & ELIZABETH A W/S VANDALL RICKY VANDALL RICKY W WALKER DANA & CAROLYN W/S WARD CHARLES A & CAREY M WARD OLIVER JENNINGS	LAUREL CREEK 24.449 ACRES LAUREL CREEK 12.67 ACRES M/L 2.21 ACRES 1.087 ACRES, LITTLE MEADOW 1 LOT, 1800 SQ. FT. 7.937 ACS M/L LITTLE MEADOWS 0.99 ACS (SURVEY) LAUREL CREEK 21/2 ACRES LAUREL CREEK 2.5 ACS M/L	285.28 369.72 146.40 'S 61.56 57.14 132.34 175.10 262.98	6441 6477 6478 6489 6503 6544	PITZER CHARLES HOWARD JR & MELISSA DAWN W/S PULLEN DAVID DUANE PULLEN DAVID DUANE REAL ESTATE BIZ LLC REID WILLIAM S & PATRICIA A W/S ROGERS PAUL & TAMMY SEARS RONALD W &	11TH AVE LOT 25' X 50' P/O LOT 12 LOT 6 QUESENBERRY FARM LOT 7 QUESENBERRY FARM 1/2 ACRE LOWER TOWN BLOCK I PART OF LOT 6 3RD AVE 1 LOT SUMMERS ST PART OF LOT 6 50X40.5	344.70 116.90 56.96 287.44 127.60
2359 2377 2407 2408 Total F TICKE 2630	COLSON REYNA W/S STONE D MELINDA & BILLINGS ANN WARD RANDALL "LIFE" DRESSLER STEPHANIE WARD RONNIE LEE JR WHEELER HAROLD J & SHERRI W/S WILLIAMS JAMES CLIFFORD JR & BRENDA SUE WILLIAMS MARK SHANE <b>03-GREEN</b> TAXPAYER NAME ADKINS JAMIE	LOT 2 WIGGINS S/D CONS: 1/13 & 2/15 17 ACRES 5 A. 102 P. GBR. RIVER HILLS 6.11 ACRES ELK KNOB 9.217 ACRES M/L NEAR NEW RIVER BRIDGE 1 ACRE ZION MOUNTAIN SULPHUR LEGAL DESCRIPTION 3 A 110 P NEW RICHMOND	227.36 87.08 424.46 131.48 406.82 11,048.84 TOTAL DUE 88.44	4433 4434 4437 4472 4537 4538 4559 4582	STOWERS GREGORY P STROMSKE DAVID M THOMAS ADAM W & ELIZABETH A W/S VANDALL RICKY VANDALL RICKY W WALKER DANA & CAROLYN W/S WARD CHARLES A & CAREY M	LAUREL CREEK 24.449 ACRES LAUREL CREEK 12.67 ACRES M/L 2.21 ACRES 1.087 ACRES, LITTLE MEADOW 1 LOT, 1800 SQ. FT. 7.937 ACS M/L LITTLE MEADOWS 0.99 ACS (SURVEY) LAUREL CREEK 21/2 ACRES LAUREL CREEK	285.28 369.72 146.40 'S 61.56 57.14 132.34 175.10	6441 6477 6478 6489 6503 6544 6595	PITZER CHARLES HOWARD JR & MELISSA DAWN W/S PULLEN DAVID DUANE PULLEN DAVID DUANE REAL ESTATE BIZ LLC REID WILLIAM S & PATRICIA A W/S ROGERS PAUL & TAMMY SEARS RONALD W & CRYSTAL G SRINIVASAN ELIZABETH MORRISS STODDARD JAMES C &	11TH AVE LOT 25' X 50' P/O LOT 12 LOT 6 QUESENBERRY FARM LOT 7 QUESENBERRY FARM 1/2 ACRE LOWER TOWN BLOCK I PART OF LOT 6 3RD AVE 1 LOT SUMMERS ST PART OF LOT 6 50X40.5 9TH AVE BLOCK 3 PART OF LOT 6	344.70 116.90 56.96 287.44 127.60 375.38
2359 2377 2407 2408 <b>Total F</b> <b>TICKE</b> 2630 2631 2632 2633	COLSON REYNA W/S STONE D MELINDA & BILLINGS ANN WARD RANDALL "LIFE" DRESSLER STEPHANIE WARD RONNIE LEE JR WHEELER HAROLD J & SHERRI W/S WILLIAMS JAMES CLIFFORD JR & BRENDA SUE WILLIAMS MARK SHANE <b>02-GREENBRIER</b> <b>03-GREEN</b> TAXPAYER T NAME ADKINS JAMIE ADKINS JAMIE ADKINS JAMIE	LOT 2 WIGGINS S/D CONS: 1/13 & 2/15 17 ACRES 5 A. 102 P. GBR. RIVER HILLS 6.11 ACRES ELK KNOB 9.217 ACRES M/L NEAR NEW RIVER BRIDGE 1 ACRE ZION MOUNTAIN SULPHUR LEGAL DESCRIPTION 3 A 110 P NEW RICHMOND 2 A NEW RIVER HILLS 1 ANEW RIVER HILLS 1 LOT	227.36 87.08 424.46 131.48 406.82 <b>11,048.84</b> <b>TOTAL</b> <b>DUE</b> 88.44 60.76 168.44 51.06	4433 4434 4437 4472 4537 4538 4559 4582 4634	STOWERS GREGORY P STROMSKE DAVID M THOMAS ADAM W & ELIZABETH A W/S VANDALL RICKY WANDALL RICKY W WALKER DANA & CAROLYN W/S WARD CHARLES A & CAREY M WARD OLIVER JENNINGS WARD RANDALL R & JACQUELINE M W/S WARD RANDALL R &	LAUREL CREEK 24.449 ACRES LAUREL CREEK 12.67 ACRES M/L 2.21 ACRES 1.087 ACRES, LITTLE MEADOW 1 LOT, 1800 SQ. FT. 7.937 ACS M/L LITTLE MEADOWS 0.99 ACS (SURVEY) LAUREL CREEK 21/2 ACRES LAUREL CREEK 2.5 ACS M/L	285.28 369.72 146.40 'S 61.56 57.14 132.34 175.10 262.98	6441 6477 6478 6489 6503 6544 6595 6652	PITZER CHARLES HOWARD JR & MELISSA DAWN W/S PULLEN DAVID DUANE PULLEN DAVID DUANE REAL ESTATE BIZ LLC REID WILLIAM S & PATRICIA A W/S ROGERS PAUL & TAMMY SEARS RONALD W & CRYSTAL G SRINIVASAN ELIZABETH MORRISS STODDARD JAMES C & MABEL M THOMAS ERIC &	11TH AVE LOT 25' X 50' P/O LOT 12 LOT 6 QUESENBERRY FARM LOT 7 QUESENBERRY FARM 1/2 ACRE LOWER TOWN BLOCK I PART OF LOT 6 3RD AVE 1 LOT SUMMERS ST PART OF LOT 6 50X40.5 9TH AVE BLOCK 3 PART OF LOT 6 8TH AVENUE 1 LOT MAIN ST 50X104 15.24 ACRES NEAR CEMETARY	344.70 116.90 56.96 287.44 127.60 375.38 683.12 53.44
2359 2377 2407 2408 <b>Total F</b> <b>TICKE</b> 2630 2631 2632	COLSON REYNA W/S STONE D MELINDA & BILLINGS ANN WARD RANDALL "LIFE" DRESSLER STEPHANIE WARD RONNIE LEE JR WHEELER HAROLD J & SHERRI W/S WILLIAMS JAMES CLIFFORD JR & BRENDA SUE WILLIAMS MARK SHANE <b>02-GREENBRIER</b> <b>03-GREEN</b> <b>TAXPAYER</b> <b>TAXPAYER</b> <b>TAXPAYER</b> <b>TAXPAYER</b> <b>ADKINS JAMIE</b> ADKINS JAMIE ADKINS JAMIE ADKINS JAMIE ADKINS JAMIE ANDREWS EDITH M & MEADOWS RANDY &	LOT 2 WIGGINS S/D CONS: 1/13 & 2/15 17 ACRES 5 A. 102 P. GBR. RIVER HILLS 6.11 ACRES ELK KNOB 9.217 ACRES M/L NEAR NEW RIVER BRIDGE 1 ACRE ZION MOUNTAIN SULPHUR LEGAL DESCRIPTION 3 A 110 P NEW RICHMOND 2 A NEW RIVER HILLS 1 A NEW RIVER HILLS	227.36 87.08 424.46 131.48 406.82 11,048.84 TOTAL DUE 88.44 60.76 168.44	4433 4434 4437 4472 4537 4538 4559 4582 4634 4635	STOWERS GREGORY P STROMSKE DAVID M THOMAS ADAM W & ELIZABETH A W/S VANDALL RICKY VANDALL RICKY W WALKER DANA & CAROLYN W/S WARD CHARLES A & CAREY M WARD OLIVER JENNINGS WARD RANDALL R & JACQUELINE M W/S	LAUREL CREEK 24.449 ACRES LAUREL CREEK 12.67 ACRES M/L 2.21 ACRES 1.087 ACRES, LITTLE MEADOW 1 LOT, 1800 SQ. FT. 7.937 ACS M/L LITTLE MEADOWS 0.99 ACS (SURVEY) LAUREL CREEK 21/2 ACRES LAUREL CREEK 2.5 ACS M/L PENTECOST CHURCH LOT 10 AC. M/L LAUREL CREEK 92 ACRES AND 47 POLES	285.28 369.72 146.40 S 61.56 57.14 132.34 175.10 262.98 97.14	6441 6477 6478 6489 6503 6544 6595 6652 6666	PITZER CHARLES HOWARD JR & MELISSA DAWN W/S PULLEN DAVID DUANE PULLEN DAVID DUANE REAL ESTATE BIZ LLC REID WILLIAM S & PATRICIA A W/S ROGERS PAUL & TAMMY SEARS RONALD W & CRYSTAL G SRINIVASAN ELIZABETH MORRISS STODDARD JAMES C & MABEL M THOMAS ERIC & MELISSA KAY W/S THOMAS ERIC J &	11TH AVE LOT 25' X 50' P/O LOT 12 LOT 6 QUESENBERRY FARM LOT 7 QUESENBERRY FARM 1/2 ACRE LOWER TOWN BLOCK 1 PART OF LOT 6 3RD AVE 1 LOT SUMMERS ST PART OF LOT 6 50X40.5 9TH AVE BLOCK 3 PART OF LOT 6 8TH AVENUE 1 LOT MAIN ST 50X104	344.70 116.90 56.96 287.44 127.60 375.38 683.12 53.44
2359 2377 2407 2408 <b>Total F</b> <b>TICKE</b> 2630 2631 2632 2633	COLSON REYNA W/S STONE D MELINDA & BILLINGS ANN WARD RANDALL "LIFE" DRESSLER STEPHANIE WARD RONNIE LEE JR WHEELER HAROLD J & SHERRI W/S WILLIAMS JAMES CLIFFORD JR & BRENDA SUE WILLIAMS MARK SHANE <b>02-GREENBRIER</b> <b>03-GREEN</b> <b>TAXPAYER</b> <b>TAXPAYER</b> <b>TAXPAYER</b> <b>TAXPAYER</b> <b>TAXPAYER</b> <b>ADKINS JAMIE</b> ADKINS JAMIE ADKINS JAMIE	LOT 2 WIGGINS S/D CONS: 1/13 & 2/15 17 ACRES 5 A. 102 P. GBR. RIVER HILLS 6.11 ACRES ELK KNOB 9.217 ACRES M/L NEAR NEW RIVER BRIDGE 1 ACRE ZION MOUNTAIN SULPHUR LEGAL DESCRIPTION 3 A 110 P NEW RICHMOND 2 A NEW RIVER HILLS 1 A NEW RIVER HILLS 1 LOT PARCEL 2-A0.08 ACRES	227.36 87.08 424.46 131.48 406.82 <b>11,048.84</b> <b>TOTAL</b> <b>DUE</b> 88.44 60.76 168.44 51.06	4433 4434 4437 4472 4537 4538 4559 4582 4634 4635 4636	STOWERS GREGORY P STROMSKE DAVID M THOMAS ADAM W & ELIZABETH A W/S VANDALL RICKY VANDALL RICKY W WALKER DANA & CAROLYN W/S WARD CHARLES A & CAREY M WARD OLIVER JENNINGS WARD RANDALL R & JACQUELINE M W/S	LAUREL CREEK 24.449 ACRES LAUREL CREEK 12.67 ACRES M/L 2.21 ACRES 1.087 ACRES, LITTLE MEADOW 1 LOT, 1800 SQ. FT. 7.937 ACS M/L LITTLE MEADOWS 0.99 ACS (SURVEY) LAUREL CREEK 21/2 ACRES LAUREL CREEK 2.5 ACS M/L PENTECOST CHURCH LOT 10 AC. M/L LAUREL CREEK 92 ACRES AND 47 POLES LAUREL CREEK 133 ACRES,	285.28 369.72 146.40 S 61.56 57.14 132.34 175.10 262.98 97.14 194.96	6441 6477 6478 6489 6503 6544 6595 6652 6666 6712	PITZER CHARLES HOWARD JR & MELISSA DAWN W/S PULLEN DAVID DUANE PULLEN DAVID DUANE REAL ESTATE BIZ LLC REID WILLIAM S & PATRICIA A W/S ROGERS PAUL & TAMMY SEARS RONALD W & CRYSTAL G SRINIVASAN ELIZABETH MORRISS STODDARD JAMES C & MABEL M THOMAS ERIC & MELISSA KAY W/S	11TH AVE LOT 25' X 50' P/O LOT 12 LOT 6 QUESENBERRY FARM LOT 7 QUESENBERRY FARM 1/2 ACRE LOWER TOWN BLOCK I PART OF LOT 6 3RD AVE 1 LOT SUMMERS ST PART OF LOT 6 50X40.5 9TH AVE BLOCK 3 PART OF LOT 6 8TH AVENUE 1 LOT MAIN ST 50X104 15.24 ACRES NEAR CEMETARY ROAD	344.70 116.90 56.96 287.44 127.60 375.38 683.12 53.44 286.60
2359 2377 2407 2408 <b>Total F</b> 2630 2631 2632 2633 2664	COLSON REYNA W/S STONE D MELINDA & BILLINGS ANN WARD RANDALL "LIFE" DRESSLER STEPHANIE WARD RONNIE LEE JR WHEELER HAROLD J & SHERRI W/S WILLIAMS JAMES CLIFFORD JR & BRENDA SUE WILLIAMS MARK SHANE <b>02-GREENBRIER</b> <b>03-GREEN</b> TAXPAYER TAXPAYER ADKINS JAMIE ADKINS JAMIE	LOT 2 WIGGINS S/D CONS: 1/13 & 2/15 17 ACRES 5 A. 102 P. GBR. RIVER HILLS 6.11 ACRES ELK KNOB 9.217 ACRES M/L NEAR NEW RIVER BRIDGE 1 ACRE ZION MOUNTAIN SULPHUR LEGAL DESCRIPTION 3 A 110 P NEW RICHMOND 2 A NEW RIVER HILLS 1 A NEW RIVER HILLS 1 A NEW RIVER HILLS 1 LOT PARCEL 2-A0.08 ACRES LITTLE MEADOWS	227.36 87.08 424.46 131.48 406.82 <b>11,048.84</b> <b>TOTAL</b> <b>DUE</b> 88.44 60.76 168.44 51.06 51.06	4433 4434 4437 4472 4537 4538 4559 4582 4634 4635 4636 4668	STOWERS GREGORY P STROMSKE DAVID M THOMAS ADAM W & ELIZABETH A W/S VANDALL RICKY VANDALL RICKY W WALKER DANA & CAROLYN W/S WARD CHARLES A & CAREY M WARD OLIVER JENNINGS WARD RANDALL R & JACQUELINE M W/S WARD RANDALL R & JACQUELINE M W/S	LAUREL CREEK 24.449 ACRES LAUREL CREEK 12.67 ACRES M/L 2.21 ACRES 1.087 ACRES, LITTLE MEADOW 1 LOT, 1800 SQ. FT. 7.937 ACS M/L LITTLE MEADOWS 0.99 ACS (SURVEY) LAUREL CREEK 21/2 ACRES LAUREL CREEK 2.5 ACS M/L PENTECOST CHURCH LOT 10 AC. M/L LAUREL CREEK 92 ACRES AND 47 POLES LAUREL CREEK	285.28 369.72 146.40 S 61.56 57.14 132.34 175.10 262.98 97.14 194.96 1,079.86	6441 6477 6478 6489 6503 6544 6595 66652 6666 6712 6713	PITZER CHARLES HOWARD JR & MELISSA DAWN W/S PULLEN DAVID DUANE PULLEN DAVID DUANE REAL ESTATE BIZ LLC REID WILLIAM S & PATRICIA A W/S ROGERS PAUL & TAMMY SEARS RONALD W & CRYSTAL G SRINIVASAN ELIZABETH MORRISS STODDARD JAMES C & MABEL M THOMAS ERIC & MELISSA KAY W/S	11TH AVE LOT 25' X 50' P/O LOT 12 LOT 6 QUESENBERRY FARM LOT 7 QUESENBERRY FARM 1/2 ACRE LOWER TOWN BLOCK I PART OF LOT 6 3RD AVE 1 LOT SUMMERS ST PART OF LOT 6 50X40.5 9TH AVE BLOCK 3 PART OF LOT 6 8TH AVENUE 1 LOT MAIN ST 50X104 15.24 ACRES NEAR CEMETARY ROAD 1 LOT 3 A NEAR TOWN	344.70 116.90 56.96 287.44 127.60 375.38 683.12 53.44 286.60 112.98 91.56

	CLASS II- OFFICIAL DELI ce is hereby given th	INQUENT LIST at the following des		<b>TICKET</b> 2691	TAXPAYER NAME AYERS PHYLLIS J & MEADOWS CHARLES & JAMES W/S	LEGAL DESCRIPTION 93 ACRES 60 POLES BROOKS	<b>TOTAL</b> <b>DUE</b> 599.00	TICKET 4721 Total For	TAXPAYER NAME WILLS BOBBY & FRITTS HEATHER W/S 03-GREEN SULPHUR	LEGAL DESCRIPTION 19 A. 40 P. STONE LICK BRANCH 3	TOTAL DUE 493.02 31,415.49
the Co	or lots of land or und unty of <u>SUMMERS</u> an	nd the tax liens that e	encum-	2693	BAILEY TERRY L & DEBORAH S W/S	LOT 13 FOX DIV.	662.58		04-HINTO TAXPAYER	ON CORP. Legal	TOTAL
	e same which are deli is for the year (or year				BENNETT DIZA LOUISE	24,788 SQ. FT. MEADOW CK	470.84	<b>TICKET</b> 5045		DESCRIPTION 1 LOT CROSS STREET	DUE 384.66
ditor f	or disposition pursua 4 on the <u>1st day of Nov</u>	nt to West Virginia C		2719 2728	BENNETT DIZA LOUISE BENNETT MILDRED	1 ACRE MEADOW CK TRACT 1 13.495 ACRES	369.44 184.88	5046 5052	ADKINS AUDREY A ADKINS BILLIE JO	1 LOT UPPER BELLEPOINT 1 LOT 50 X 140 ON HILL	192.90 223.58
Upor	n certification to the A	uditor, tax liens on ea		2733	BENNETT ROBERT WAYNE	LICK CREEK 1 LOT 14,430 SQ. FT.	489.04	5053 5065	ADKINS BILLIE JO ADKINS JACKIE JOE	1 LOT & 1/4 ACRE ON HILL 1 LOT HERMAN ST	66.24 158.28
or und	ned tract or lot, or eac ivided interest thereir	n, shall be sold at publ	lic auc-	2751	& DIZA LOUISE W/S BERRY RANDALL &	MEADOW CREEK 2.0 ACRES, NEW RIVER HILLS	128.25	5065	ADKINS JACKIE JOE	123 JUNK HOME BLOCK N LOT 69 TAYLOR ST	511.32
be less	the highest bidder in than the taxes, interest	est, and charges whic	h shall	2781 2782	REBECCA W/S BINION CAROL BINION CAROL	PARCELS 41,42 & 43 0.83 ACRES TUG CREEK	61.56 56.32	5073	ADKINS JOHN & ETALS "LIFE"	CONSD: 1/14 & 1/15 1 LOT & LOT#7	238.20
be due lowing	thereon to the date of table:	f sale, as set forth in t	the fol-	2782 2783 2802	BINION CAROL BINION CAROL BLEVINS RHONDA L	12 ACRES TUG CREEK 27.87 ACS(H.T)&(2-HSE-CONST	282.32	5085	ADKINS ROY LEE	BLOCK 4 LOTS 4-5 814 TEMPLE ST	338.10
	2022 REA			2806	BOER ED	LAUREL CREEK 91 ACRES AND 120 POLES	1,097.24	5087 5113	ADKINS THOMAS RAY	12TH AVE SMITH HOLLOW BLOCK Z 302 1/2 JAMES ROW	67.66 296.72
TICLED	01-FORE	LEGAL	TOTAL	2852	BOWYER NEON M	MORRIS FORK 1 LOT 100 X 100	212.48	5122	ANGOTTI JAYNE & ETALS		1,499.80
<b>TICKET</b> 106	NAME BOLTON BIRDINE	DESCRIPTION 5.02 ACS SURVEY RED ROCK	<b>DUE</b> 161.84	3044	CALES JOHNNY W SR & LISA M W/S	NEW RIVER HILLS 3 ACRES LAUREL CREEK	51.74	5123	ANGOTTI JAYNE & ETALS	BLOCK H 40X80 PT LOTS 21-22 BELLEPOINT GARDEN ST	
178	CEDAR BRANCH NATIVE LODGE INC	5.7 A. NEW RIVER HILLS	336.60	3074	CARRAWAY MARTHA SUE & ENNIS GLENN JESSE	7 ACRES HUMP MOUNTAIN HOUSE TRAILER	123.92	5161 5162	BAILEY CARLO BINION BAILEY CAROL BINION	REM OF LOTS 91,92,93,94,95,96 QUESS ADDN LOTS 73 THRU 80	6 63.74 63.74
301	DOLIN DAVID & HEATHER W/S	SEC. C, LOT 14, CHEROKEE STRIP HT	88.86	3075	CARTER DONALD & GRETCHEN W/S	LICK CREEK"SURF" 81 ACRES 55 POLES	172.06	5162	BAILEY CAROL BINION	QUESS ADDN LOTS 101 THRU 108	62.30
302 324	DOLIN DAVID A & HEATHER W/S ELLIS WOODROW LEE	LOT B-14, CHEROKEE STRIP 7.4 A. BRADSHAW RUN	118.12 118.26	3076 3130	CARTER DONALD & GRETCHEN W/S COX LARRY "LIFE" ETALS	58 ACRES 105 POLES LICK CREEK "SURF" 1.5 ACRES, LITTLE MEADOWS	144.20 415.50	5164	BAILEY DEBORAH SUSAN		1,010.82
324 325 326	ELLIS WOODROW LEE ELLIS WOODROW LEE ELLIS WOODROW LEE	0.65 AC BRADSHAW RUN 6.75 AC M/L	73.70	3131 3160	COX LARRY "LIFE" ETALS CROOK DONNA GAYE	10 ACRES, LITTLE MEADOWS 2 ACS& HOUSE(D.W-PP)		5187	BANKS BELINDA A	CORNER AVIS BLOCK E PART LOT 6 PEPPER BUILDING	531.30
327	ELLIS WOODROW LEE	BRADSHAW RUN 24 1/2 A. BRADSHAW RUN	270.94	3166	CURRY JENNIE A WELCH &	MEADOW CREEK CONSD: 3/4 & 3/5 1AC &	299.94	5227	BINION CAROL	LOTS 85-90 QUESENBERRY ADDN	58.38
378 427	FRIENDS OF APPALACHIE, LTD H3 LLC	22.78 A STINKING LICK 32 ACS FEE	420.22 318.14	3199	WELCH MICHAEL TODD DICK BILLY JOE JAMES EARL & HOBERT RAY	1AC16P (2ACS 16P) BLEAU PR( 1 ACRE LAUREL CREEK	158.94	5309	BUCKLAND RONALD E & LISA A W/S	PART 1 LOT-H.T. 50X80X50X75	52.82
127	II LLC	NEW RIVER HILLS CERT N0#450004	510.14	3204	DICK HOBERT RAY	12 AC 22 POLES&R/W LAUREL CREEK	268.32	5341 5409	CALES JACOB CLARK COLEMAN JEFFREY N &	PART LOT 12 BLK 1 2ND AVE BLOCK N LOT 66	338.10 376.82
428	HAGER PHILLIP DWAYNE	3.016 ACRES NEW RIVER HILLS	86.82	3235	DUNN CLARK E & KATHLEEN C W/S	1 LOT 2730 SQ. FT. MEADOW CREEK	85.28	5472	JESSICA COLEMAN "LIFE" D&M RECYCLING	TAYLOR STREET	3,583.44
726 736	MULLINS CHARLES & MULLINS SETH S NEEDHAM BARRY W	LOT 5, SEC.G, HOLLY GROVE S/D 5.008 ACS.	210.66 557.94	3251 3266	ENGLAND MICHAEL S & DONNA C W/ S EVERETT HELEN MEIER	20 ACRES LICK CREEK CONSD: 32/29 & 32/30	215.16 110.94	5504	INCORPORATED DENT DAVID D &	1 LOT 50 X 150	419.46
737	NEEDHAM BARRY W	TOWER HILL TOWER HILL	149.44	3280	FITZMAURICE SENA LOUISE	1.33& 25ACS "SURF"	414.84	5553	JENNIFER W/S ELWOOD JOHN & BETTY "LIFE" JACK & ETALS	TEMPLE ST. BLOCK K LOT PT 12 6TH AVE	286.82
764	PECK RICHARD &	2 AC 69 A. KISSINGERS RUN	714.16		& JOHN HURT (ANN C TRUSTEES)	LAUREL CREEK		5554	ELWOOD JOHN K & BETTY "LIFE" JACK & ETALS	BLOCK Z JAMES ROW	295.46
799	STEWART MCDOUG REDMAN MICHAEL W &	LOT 7, SEC. H, HOLLY GROVE S/D	142.38	3281	FITZMAURICE SENA LOUISE & JOHN HURT (ANN C TRUSTEES)	7 ACRES LAUREL CREEK	100.02	5574	EVPLLC	STORE ON TRIANGLE LOT	1,036.16
800	JAMES S REDMAN MICHAEL W & JAMES S	GROVE S/D LOT 8, SEC. H, HOLLY GROVE S/D	98.94	3282	FITZMAURICE SENA LOUISE & JOHN HURT	8 AC LAUREL CREEK	106.10	5701 5715	GORE DENNIS & RUDOLPH W/S	1 LOT UPPER HINTON	328.82 225.44
829	RICHMOND RODNEY D & WILMA L W/S	2 A. GREENBRIER RIVER HIL		3294	(ANN C TRUSTEES) FLESHMAN DARLENE	0.64 ACRES	277.32	5715	GORE RUDOLPH R & DANIELLE W/S GRANT LINDA & HARVEY	LOT 30 X 60 PART OF LOT 23 111 MAIN STREET LOT 23 BLK 0	110.30
839	ROE HERMAN JR & CHARLOTTE L W/S	LOT 9 SEC C CHEROKEE STRIP	65.82	3324	FRIAS GABINO	LICK CREEK 1.25 ACRES & MOBILE HOME	402.56	5719	SHIRLEY W/S GRANT LINDA & HARVEY	GREENBRIER FRONT LOT 24 GREENBRIER FRONT	418.02
841 842	ROMANELLO ANTHONY & ET ALS ROMANELLO ANTHONY &	10.5 A. FOREST HILL CONS: 7/44, 7/43, 7/45	133.16 591.12	3349	GRAHAM CHRISTOPHER J	HUMP MOUNTAIN 100 ACRES NEW RIVER	580.36	5720	SHIRLEY W/S GRANT LINDA & HARVEY	BLOCK O LOTS 25-26 BLOCK O	184.86
843	TOMMI LYNN W/S	& 7/46.1 2 DWELLINGS	449.72	3418 3420	GWINN JUDY GWINN KENNETH &	1.145 ACS M/L 1.18 ACRES	344.46 351.66	5726	SHIRLEY W/S GREEN MARCIA	GARAGE BLOCK Z PART OF LOT 3 306 1/2 JAMES ROW	166.94
862	TOMMI LYNN W/S SAMMONS LAWRENCE &	.642 ACRE TOWER HILL	120.76	3463	CRYSTAL W/ HANNAH FAMILY TRUST	HUMP MOUNTAIN 71 AC	832.26	5747	GUNNOE KATHERINE & RICHARD H W/S	PT LOT 3 & 4 ALL LOT 5 COME AC E PT LTS 8 & 9, LOTS 10-13	\$ 867.04
932	SHONDI & LESTER DOUGIE STE ESPRIT DE CORPS LLC	CONSD: 12/18 & 12/20 2AC & LOT	205.42	3464	HANNAH FAMILY TRUST	WALLOW HOLE MOUNTAIN 78 ACRES WALLOW HOLE MOUNTAIN	469.66	5751	GUNNOE RICHARD M	LOTS 5,6,7,8 & STRIP	1,910.10
946	STONE VICTORIA	LOT 3, SEC. E, CHEROKEE STRIP	177.14	3483	HARRAH JOHN	2 ACRES HUMP MOUNTAIN	72.88	5786 5787	HARTWELL THOMAS LYNN HARVEY ERIC M & SANDRA	BLOCK Y LOTS 2-3 BALLENGEE ST LOTS 1 & 2	278.78 47.48
947	STONE VICTORIA	LOT 4, SEC. E, CHEROKEE STRIP	71.06	3614	KENNEDY JEREMIAH 100% 2/3 LIFE GILL SELINA	2.598 ACRES SURVEY C-90A	294.70	5800	R & ULRICH AUDRA J W/S HEATH MARION H	FOX & MCCOLL ADDN (H.T.) LOT A	111.54
950 1036	SWANSON BETTY WALTHALL WALLS RICHARD D &	LOT 8 APPROX 10.84 A BRADSHAW RUN 57.29 ACRES	140.02 584.77	3709	1/3 LIFE ON HOUSE LILLY GLENN & JOANN W/S	1 ACRE LITTLE MEADOWS	96.32	5801	HEATH MARION H	THOMPSON HILL LOT B	631.82
	MICHELLE W/S 01-FOREST HILL	WHEEL RUN	6,843.55	3710	LILLY GLENN D & JOANN C & AMANDA L POWER W/S		768.36	5851	HUME GEORGE R & SUE B	THOMPSON HILL BLOCK X PART OF LOT 4 BALLENGEE ST	565.92
	02-GREE	NBRIER LEGAL	TOTAL	3719 3732	LINGO LISA M LORTON BERTHA & J C	19.46 ACRES "SURF" 1 ACRE 80 POLES	709.12 66.82	5860	ISNER DAVID WESLEY & KIMBERLY B W/S	BLOCK C LOTS 1-2-3	67.66
<b>TICKET</b> 1329	NAME	<b>DESCRIPTION</b> 1/2 LOT GBR. RIVER HILLS	DUE 158.94	3733	"ESTATE" LORTON BERTHA & J C "ESTATE"	MEADOW CREEK 120 POLES LITTLE MEADOWS	60.76	5861	ISNER DAVID WESLEY & KIMBERLY	BLOCK 6 LOT 3 10TH AVE	98.14
1334	LLC ADKINS BRANDON M	86.5X25 6 A. M/L. TUG CREEK	150.26	3735	LOUDERMILK LAWRENCE & ROSELEE W/S		186.82	5862	J&D PROPERTIES LLC	BLOCK P LOT 5 TEMPLE ST 516 TEMPLE	583.22
1350 1362	ADKINS JACKIE JOE ADKINS SHAWN & FOX	CONSD: 10/11.1 & 10/12.1 1LOT & STRIP& H.T. 6.62 ACRE NEW RIVER HILLS	297.32 5 485.32	3736	LOUDERMILK LAWRENCE & ROSELEE W/S	1 ACRE AND 80 POLES HUMP MOUNTAIN	58.00	5863 5864	J&D PROPERTIES LLC J&D PROPERTIES LLC	BLOCK P LOT 6 522 TEMPLE STREET BLOCK P P/O LOTS 10-11-12	593.92 555.20
1427	CANDICE BENNETT ORA FLORENCE	150X235, BIG CREEK	216.32	3740	LOWERY JAMES T & BEA A W/S MARTIN VANESSA DAWN	14 ACRES KEENEYS KNOB	379.74 381.16	5865	J&D PROPERTIES LLC	312 6TH AVE 1/2 OF 14 MIDDLE HINTON	328.82
1524	CISCO PEGGY	3 ISLANDS NEAR MOUTH OF WOLF CREEK	175.50	3769 3785	MARTIN VANESSA DAWN MCCLANAHAN STANLEY L & MARY J W/S	2 ACRES & 81 POLES 2.12 ACRES LICK CREEK	609.86	5912	KEATON HARRY LEE &	112 MAIN SOCCER HOUSE STRIP, CEDAR AVENUE	51.60
1537 1550	COLLINS YVONNE CORNERSTONE FAMILY SERV OF WV GREENBRIER	2 A. FOREST HILL ROAD 15.15 ACRES "PLAT 55-358" GREENBRIER RIVER	499.94 285.00	3811	MCKINNEY DAVID	1.97 ACS M/L LAUREL CREEK	99.76	5979	REGINA W/S LILLY EDWARD	92.62X4'8 1/2"X98X4'8 1/2" 822 TEMPLE BLK 4 LOT PO 6	119.58
1567	CEMETERY COX GARNET	38 1/2 A. NEW RIVER HILLS	656.64	3822 3874	MEADOWS ANNE J MILLER JEFFREY P &	1 LOT 118 X 103 MEADOW CREEK HUMP MT	94.96 170.26	6017	LITTLEJOHN MICHAEL T	BLOCK 4 PART OF LOTS 11-12 FRONT STREET & BALLENGEI	
1603 1662	DARRAH JAN FOX DAVID J	2.48 A. NEW RIVER HILLS 67.5 ACRES NEW RIVER HILL		3944	PAMELA G W/S MYERS ROBERT W & BUFFY	8.83 ACRES SURVEY C-58C	1,075.16	6034 6055	LORENZ JOEL	BLOCK F P/O LOT 7 SUMMERS ST	483.32
1674 1819	G B P ACQUISITION INC GREENBRIER CEMETERY HOLLAND THOMAS C &	2.34 ACRES NEAR GREENBRIER CEMETERY 2 A. BIG CREEK	118.12 209.84	3945	MYERS ROBERT W & BUFFY M W/S	14.90 ACRES	176.72	6067	MANN AMY R MANSFIELD JOHNNY WAYNE	1 LOT 50X50 SUMMERS ST 1 LOT 80X104 MAXWELL	114.22 1,056.14
1959	TERESA W/S MARTIN VANESSA	80 P. GOOSE NECK TURN	65.00	3946 3947	MYERS ROBERT W & BUFFY M W/S MYERS ROBERT W &	25.6 ACRES 40 ACRES	293.56 451.40	6082	MARTIN VANESSA	ROAD & 10' RIGHT OF WAY CAR 5 A. GOOSE NECK TURN	R LOT 411.00
2009	MEADOWS ICIE VIOLET "LIFE" ETAL	5.5 A. LITTLE WOLF CREEK	107.90	3948	BUFFY M W/S MYERS ROBERT W &	6.75 ACS M/L	131.08	6111 6115	MAXWELL SHANNON J	0.16 ACRE WEST END 69.5 X 136	244.18
2010 2015	MEADOWS ICIE VIOLET "LIFE" ETAL MEADOWS MICHAEL	9 ACRES LITTLE WOLF CREE D94 PG 159 1 ACRE LITTLE WOLF CREEK		3973	BUFFY M W/S NORTHERN DUSTIN L	1/10 OF AN ACRE	354.70	6115	MCBRIDE ERICA M MCBRIDE WILLIAM JAY &	BLOCK H LOTS 3-4 MILLER AVE BLOCK F LOTS 15-16	444.60 576.40
2010	WAYNE II & YOLANDA SUE	HOUSE TRAILER 36 ACS 80 POLES	46.54	3980	OHIO VALLEY UNIVERSITY INC	LAUREL CREEK 14 ACS COAL ONLY	46.54	6122	KATHY L W/S MCGUIRE DENNIS R	MILLER AVE BLOCK 2 P/O LOTS 5-6	73.02
2061	INC OHIO VALLEY UNIVERSITY		46.54	3981	OHIO VALLEY UNIVERSITY INC	17 ACRES COAL ONLY	46.54	6123 6125	MCGUIRE DENNIS R MCGUIRE SARAH	4TH AVE LOT 11 JAMES STREET PART LOTS 7-8 BLK X	401.96 194.94
2062	INC OHIO VALLEY UNIVERSITY INC	COAL ONLY 2 ACS 40 POLES COAL ONLY	46.54	3982	OHIO VALLEY UNIVERSITY INC	66.5 ACRES COAL ONLY	47.90	6143	MEADOR DONALD	4TH AVE LOT 76	194.94
2063	OHIO VALLEY UNIVERSITY INC	10 ACS 48 POLES COAL ONLY	46.54	3983 3984	OHIO VALLEY UNIVERSITY INC OHIO VALLEY	1 ACRE COAL ONLY 27 ACS 120 POLES	46.54 46.54	6155	MEADOR DONALD & PAT W/S	FAYETTE ST 1 LOT (GREENBRIER FRONT)	806.90
2064 2065	INC	10 ACS 48 POLES COAL ONLY 24 ACS 30 POLES	46.54 46.54	4002	UNIVERSITY INC PATTERSON CLYDE W	COAL ONLY 2.50 ACRES LAUREL CREEK	344.60	6159 6163	MEADOR DONALD & PATRICIA W/S MEADOR DONALD &	PART LOT 3-13TH AVE & TEMPLE ST. BLOCK R PART OF LOT 7	56.96 811.02
2065	OHIO VALLEY UNIVERSITY INC OHIO VALLEY UNIVERSITY	COAL ONLY	46.54 46.54	4078	REDDEN BASIL & KRISTA ETALS	363 SOURWOOD MOUNTAIN R 1 ACRE LITTLE MEADOWS "EEE"	OAD 292.48	6165	PATRICIA W/S MEADOR DONALD K	3RD AVE PART OF LOT MAIN ST	474.04
2067	INC OHIO VALLEY UNIVERSITY	COAL ONLY 9 ACS 10 POLES	46.54	4127	E IALS RICHMOND JOHN A (EST. "FEE")	LITTLE MEADOWS "FEE" 298.14 ACRES M/L NEW RIVER HILLS	2,591.56	6170	MEADOR DONALD K &	24X125 PART LOT 79 MAIN ST	323.48
2068	INC OHIO VALLEY UNIVERSITY INC	COAL ONLY 15 ACS COAL ONLY	46.54	4130 4156	RICHMOND JOSEPH H RICHMOND RUTH CAROL	CONSD: 3/26,27,28,29,29.1,25 112 ACRES 1 HSE	418.94 752.60	6233	PATRICIA A W/S MITCHELL EUGNE H III & ROOKSTOOL JENNIFER L W/S	MAIN ST 1 LOT UNION ST	250.16
2069		22 ACS 80 POLES COAL ONLY	46.54	4417	STIFFLER STEPHANIE &	LAUREL CREEK 1/2 ACRE APPROX.	548.64	6246	MONTI ANDREW S	BLOCK J LOT 2 406 SUMMERS STREET	515.24
2070	OHIO VALLEY UNIVERSITY INC	5 AC 40 POLES COAL ONLY	46.54	4419	TONY W/S STIFFLER TROY & STEPHANIE & ELLISON	MEADOW CREEK 1 LOT SURFACE MEADOW CK	414.70	6314 6372	NEELY NANCY PACK ARTHUR	BLK F LOT 10 SUMMERS ST PART LOT UPPER HINTON	53.44 83.72
2086 2099	PARKER DONALD JR & PATRICIA W/S PEGRAM DOROTHY M &	CONSD: 4/52.9 & 7/59.34 352.21 ACS& MINERALS 1/2 OF LOT 3, LOT 5, LOT 4	2,758.72 189.44	4420	LORI W/S STIFFLER TROY D	1 LOT,	88.44	6373	EST PACK CHRIS & JUANITA	BLOCK X LOT 9 50 X 140	83.72 90.74
2100	ROSCOE MCVE PEGRAM RUSSELL L &	GBR. RIVER LOTS 1-2 & 1/2 OF 3	224.20	4421	STODDARD ALBERT H JR & IREDA MAE W/S	MEADOW CREEK 131.7 ACRES, NEW RIVER HILLS	722.40	6392	MCCRAY W/S PARKER ROBERT &	BALLENGEE ST 1 LOT 155	226.26
2121	DOROTHY PRINCE JOSEPH &	GREENBRIER RIVER BIG CAVE HOLLOW	245.14	4423 4425	STONE BARBARA K STONE JAMES O &	6.01 ACRES MEADOW CREEK TRACT 6, 6,740 SQ. FT.	393.42 78.12	6406	GLENNA W/S PEDEN OLIVIA	RIVERVIEW 1 STRIP ACROSS FROM LOTS 8-9 RIVERSIDE DRIVE	111.54
2164	CHRISTINA W/S ROLLINGS CHRISTOPHER & COLSON REYNA W/S	8 ACRES 75 ACRES M/L POWLEYS CREEK	1,491.18	4426	BARBARA KAY W/S STONE JAMES O &	MEADOW CK 7.81 ACRES OR 10 ACRES M/L		6407	PEDEN OLIVIA	BLOCK D LOTS 8-9 CENTRAL AVE	635.12
2282	STONE D MELINDA & BILLINGS ANN	LOT 2 WIGGINS S/D	114.50	4432	BARBARA KAY STOWERS GREGORY P	HUMP MTN.(BASEMENT & OUT 1 13.51 ACRES NEW RIVER HILLS	BLD) 157.58	6422	PERRINE WILLIAM H & SHIRLEY R W/S	PART LOT 25 MAIN STREET 9077 SQUARE FEET	524.52
2358	WARD RANDALL "LIFE" DRESSLER STEPHANIE	CONS: 1/13 & 2/15 17 ACRES	227.36	4433	STOWERS GREGORY P	NEW RIVER HILLS 3.81 ACRES LAUREL CREEK	85.00	6440	PITZER CHARLES HOWARD JR & MELISSA DAWN W/S DITZER CHARLES HOWARD	BLOCK 8 P/O LOT 11 11TH AVE	333.38
2359 2377	WARD RONNIE LEE JR WHEELER HAROLD J & SHERRI W/S	5 A. 102 P. GBR. RIVER HILLS 6.11 ACRES ELK KNOB	87.08 424.46	4434	STOWERS GREGORY P	24.449 ACRES LAUREL CREEK	285.28	6441 6477	PITZER CHARLES HOWARD JR & MELISSA DAWN W/S PULLEN DAVID DUANE	LOT 25' X 50' P/O LOT 12 LOT 6 OUESENBERRY FARM	79.62 344.70
2407	SHERRI W/S WILLIAMS JAMES CLIFFORD JR & BRENDA SUE	9.217 ACRES M/L	131.48	4437 4472	STROMSKE DAVID M THOMAS ADAM W & EUZABETH A W/S	12.67 ACRES M/L 2.21 ACRES	369.72 146.40	6477 6478 6489	PULLEN DAVID DUANE PULLEN DAVID DUANE REAL ESTATE BIZ LLC	LOT 7 QUESENBERRY FARM 1/2 ACRE	116.90 56.96
2408	WILLIAMS MARK SHANE	1 ACRE ZION MOUNTAIN	406.82	4537 4538	ELIZABETH A W/S VANDALL RICKY VANDALL RICKY W	1.087 ACRES, LITTLE MEADOW 1 LOT, 1800 SQ. FT.	'S 61.56 57.14	6503	REID WILLIAM S &	LOWER TOWN BLOCK I PART OF LOT 6	287.44
Total For	02-GREENBRIER 03-GREEN		11,048.84	4559	WALKER DANA & CAROLYN W/S	7.937 ACS M/L LITTLE MEADOWS	132.34	6544	PATRICIA A W/S ROGERS PAUL & TAMMY	3RD AVE 1 LOT SUMMERS ST	127.60
TICKET	TAXPAYER NAME	LEGAL DESCRIPTION	TOTAL DUE		WARD CHARLES A & CAREY M	0.99 ACS (SURVEY) LAUREL CREEK	175.10	6595	SEARS RONALD W & CRYSTAL G	PART OF LOT 6 50X40.5 9TH AVE	375.38
2630 2631	ADKINS JAMIE ADKINS JAMIE	3 A 110 P NEW RICHMOND 2 A NEW RIVER HILLS	88.44 60.76	4634 4635	WARD OLIVER JENNINGS WARD RANDALL R &	21/2 ACRES LAUREL CREEK 2.5 ACS M/L PENTECOST CHURCH LOT	262.98 97.14	6652	SRINIVASAN ELIZABETH MORRISS	BLOCK 3 PART OF LOT 6 8TH AVENUE	683.12
2632 2633	ADKINS JAMIE ADKINS JAMIE	1 A NEW RIVER HILLS 1 LOT	168.44 51.06	4636	JACQUELINE M W/S WARD RANDALL R &	10 AC. M/L LAUREL CREEK	194.96	6666 6712	STODDARD JAMES C & MABEL M THOMAS ERIC &	1 LOT MAIN ST 50X104 15.24 ACRES NEAR CEMETARY	53.44 Y 286.60
2664	ANDREWS EDITH M & MEADOWS RANDY & RAMONA W/S	PARCEL 2-A0.08 ACRES LITTLE MEADOWS	51.06	4668	JACQUELINE M W/S WEST VIRGINIA TIMBER LLC		1,079.86	6712	MELISSA KAY W/S THOMAS ERIC J &	ROAD 1 LOT 3 A NEAR TOWN	112.98
2682	RAMONA W/S AYERS ACIE & PHYLLIS "LIFE" & ETALS	2 ACRES LAUREL CREEK	140.02	4678	WHITT ROBERT & DREMA	LAUREL CREEK 133 ACRES, LAUREL CREEK	1,755.90	6714	MELISSA KAY W/S THOMAS ERIC JAMES	PART LOT AVIS	91.56
										(Continued On N	слі rage)

	<u>CLASS II-</u> <u>OFFICIAL DEL</u> ce is hereby given th	INQUENT LIST nat the following des		<b>TICKET</b> 2691	AYERS PHYLLIS J & MEADOWS CHARLES	LEGAL DESCRIPTION 93 ACRES 60 POLES BROOKS		TICKET 4721	WILLS BOBBY & FRITTS HEATHER W/S	DESCRIPTION 19 A. 40 P. STONE LICK BRANCH	<b>TOTAL</b> <b>DUE</b> 493.02
tracts	or lots of land or une unty of <u>SUMMERS</u> ar	divided interests the	rein in	2693	& JAMES W/S BAILEY TERRY L & DEBORAH S W/S	LOT 13 FOX DIV.	662.58	Total For	03-GREEN SULPHUR 04-HINTC	N CORP.	51,415.49
ber the	e same which are deli s for the year (or year	nquent for the nonpa	yment		BENNETT DIZA LOUISE	24,788 SQ. FT. MEADOW CK	470.84	<b>TICKET</b> 5045	TAXPAYER NAME ADKINS AUDREA	LEGAL DESCRIPTION 1 LOT CROSS STREET	TOTAL DUE 384.66
ditor f	or disposition pursua 4 on the <u>1st day of Nov</u>	nt to West Virginia C		2719 2728	BENNETT DIZA LOUISE BENNETT MILDRED	1 ACRE MEADOW CK TRACT 1 13.495 ACRES	369.44 184.88	5046 5052	ADKINS AUDREY A ADKINS BILLIE JO	1 LOT UPPER BELLEPOINT 1 LOT 50 X 140 ON HILL	192.90 223.58
Upor	n certification to the A	uditor, tax liens on ea		2728	BENNETT ROBERT WAYNE	LICK CREEK 1 LOT 14,430 SQ. FT.	489.04	5053 5065	ADKINS BILLIE JO	1 LOT & 1/4 ACRE ON HILL	66.24
or und	ned tract or lot, or eac ivided interest therein	n, shall be sold at publ	ic auc-	2751	& DIZA LOUISE W/S BERRY RANDALL &	MEADOW CREEK 2.0 ACRES, NEW RIVER HILLS	128.25	5065	ADKINS JACKIE JOE ADKINS JACKIE JOE	1 LOT HERMAN ST 123 JUNK HOME BLOCK N LOT 69 TAYLOR ST	158.28 511.32
be less	the highest bidder in than the taxes, intere-	est, and charges whic	h shall	2781 2782	REBECCA W/S BINION CAROL BINION CAROL	PARCELS 41,42 & 43 0.83 ACRES TUG CREEK	61.56 56.32	5073	ADKINS JOHN & ETALS "LIFE"	CONSD: 1/14 & 1/15 1 LOT & LOT#7	238.20
be due lowing	thereon to the date of table:	f sale, as set forth in t	he fol-	2783 2802	BINION CAROL BLEVINS RHONDA L	12 ACRES TUG CREEK 27.87 ACS(H.T)&(2-HSE-CONST)	282.32	5085 5087	ADKINS ROY LEE ADKINS THOMAS RAY	BLOCK 4 LOTS 4-5 814 TEMPLE ST 12TH AVE	338.10 67.66
-	2022 REA 01-FORE			2806	BOER ED		1,097.24	5113	AMAYESING RENTALS LLC	SMITH HOLLOW BLOCK Z 302 1/2 JAMES ROW	296.72
TICKET	TAXPAYER	LEGAL DESCRIPTION	TOTAL DUE	2852	BOWYER NEON M	MORRIS FORK 1 LOT 100 X 100 NEW RIVER HILLS	212.48	5122	ANGOTTI JAYNE & ETALS	BELLEPOINT GARDEN STREET	
106	BOLTON BIRDINE	5.02 ACS SURVEY RED ROCK	161.84	3044	CALES JOHNNY W SR & LISA M W/S	3 ACRES LAUREL CREEK	51.74	5123 5161	ANGOTTI JAYNE & ETALS BAILEY CARLO BINION	BLOCK H 40X80 PT LOTS 21-22 BELLEPOINT GARDEN ST REM OF LOTS 91,92,93,94,95,96	
178	CEDAR BRANCH NATIVE LODGE INC	5.7 A. NEW RIVER HILLS	336.60	3074 3075	CARRAWAY MARTHA SUE & ENNIS GLENN JESSE CARTER DONALD &	7 ACRES HUMP MOUNTAIN HOUSE TRAILER LICK CREEK"SURF"	123.92 172.06	5162	BAILEY CAROL BINION	QUESS ADDN LOTS 73 THRU 80	63.74
301 302	DOLIN DAVID & HEATHER W/S DOLIN DAVID A & HEATHER	SEC. C, LOT 14, CHEROKEE STRIP HT LOT B-14. CHEROKEE STRIP	88.86 118.12	3075	GRETCHEN W/S CARTER DONALD &	81 ACRES 55 POLES 58 ACRES 105 POLES	144.20	5163	BAILEY CAROL BINION	QUESS ADDN LOTS 101 THRU 108 QUESS ADDN	62.30
324	W/S ELLIS WOODROW LEE	7.4 A. BRADSHAW RUN	118.26	3130	GRETCHEN W/S COX LARRY "LIFE" ETALS	LICK CREEK "SURF" 1.5 ACRES, LITTLE MEADOWS		5164	BAILEY DEBORAH SUSAN	-	1,010.82
325 326	ELLIS WOODROW LEE ELLIS WOODROW LEE	0.65 AC BRADSHAW RUN 6.75 AC M/L BRADSHAW RUN	73.70 126.28	3131 3160	COX LARRY "LIFE" ETALS CROOK DONNA GAYE	10 ACRES, LITTLE MEADOWS 2 ACS& HOUSE(D.W-PP) MEADOW CREEK	414.16 754.22	5187	BANKS BELINDA A	BLOCK E PART LOT 6 PEPPER BUILDING	531.30
327 378	ELLIS WOODROW LEE FRIENDS OF APPALACHIE,	24 1/2 A. BRADSHAW RUN 22.78 A STINKING LICK	270.94 420.22	3166	CURRY JENNIE A WELCH & WELCH MICHAEL TODD	CONSD: 3/4 & 3/5 1AC & 1AC16P (2ACS 16P) BLEAU PRO		5227 5309	BINION CAROL BUCKLAND RONALD E &	LOTS 85-90 QUESENBERRY ADDN PART 1 LOT-H.T.	58.38 52.82
427	LTD H3 LLC	32 ACS FEE	318.14	3199 3204	DICK BILLY JOE JAMES EARL & HOBERT RAY DICK HOBERT RAY	1 ACRE LAUREL CREEK 12 AC 22 POLES&R/W	158.94 268.32	5341	LISA A W/S CALES JACOB CLARK	50X80X50X75 PART LOT 12 BLK 1	338.10
428	HAGER PHILLIP DWAYNE	NEW RIVER HILLS CERT N0#450004 3.016 ACRES	86.82	3235	DUNN CLARK E &	LAUREL CREEK 1 LOT 2730 SQ. FT.	85.28	5409	COLEMAN JEFFREY N & JESSICA COLEMAN "LIFE"	2ND AVE BLOCK N LOT 66 TAVLOB STREET	376.82
726	MULLINS CHARLES &	NEW RIVER HILLS LOT 5, SEC.G, HOLLY	210.66	3251	KATHLEEN C W/S ENGLAND MICHAEL S &	MEADOW CREEK 20 ACRES	215.16	5472	D&M RECYCLING INCORPORATED	TAYLOR STREET     1 LOT 17 UPPER HINTON	3,583.44
736	MULLINS SETH S NEEDHAM BARRY W	GROVE S/D 5.008 ACS. TOWER HILL	557.94	3266	DONNA C W/ S EVERETT HELEN MEIER	LICK CREEK CONSD: 32/29 & 32/30 1.33& 25ACS "SURF"	110.94	5504	DENT DAVID D & JENNIFER W/S	1 LOT 50 X 150 TEMPLE ST.	419.46
737	NEEDHAM BARRY W	TOWER HILL 2 AC	149.44	3280	FITZMAURICE SENA LOUISE & JOHN HURT		414.84	5553 5554	ELWOOD JOHN & BETTY "LIFE" JACK & ETALS ELWOOD JOHN K & BETTY	BLOCK K LOT PT 12 6TH AVE BLOCK Z	286.82 295.46
764	PECK RICHARD & STEWART MCDOUG	69 A. KISSINGERS RUN	714.16	3281	(ANN C TRUSTEES) FITZMAURICE SENA LOUISE		100.02	5574	"LIFE" JACK & ETALS EVP LLC	JAMES ROW	1,036.16
799 800	REDMAN MICHAEL W & JAMES S REDMAN MICHAEL W &	LOT 7, SEC. H, HOLLY GROVE S/D LOT 8, SEC. H, HOLLY	142.38 98.94	3282	& JOHN HURT (ANN C TRUSTEES) FITZMAURICE SENA LOUISE	LAUREL CREEK	106.10	5701	GORE DENNIS &	STORE ON TRIANGLE LOT 1 LOT UPPER HINTON	328.82
829	JAMES S RICHMOND RODNEY D &	GROVE S/D 2 A. GREENBRIER RIVER HILL			& JOHN HURT (ANN C TRUSTEES)	LAUREL CREEK		5715	RUDOLPH W/S GORE RUDOLPH R & DANIELLE W/S	LOT 30 X 60 PART OF LOT 23 111 MAIN STREET	225.44
839	WILMA L W/S ROE HERMAN JR &	LOT 9 SEC C	65.82	3294 3324	FLESHMAN DARLENE FRIAS GABINO	0.64 ACRES LICK CREEK 1.25 ACRES & MOBILE HOME	277.32 402.56	5718	GRANT LINDA & HARVEY SHIRLEY W/S	LOT 23 BLK 0 GREENBRIER FRONT	110.30
841	CHARLOTTE L W/S ROMANELLO ANTHONY & ET ALS	CHEROKEE STRIP 10.5 A. FOREST HILL	133.16	3349	GRAHAM CHRISTOPHER J	HUMP MOUNTAIN 100 ACRES	580.36	5719 5720	GRANT LINDA & HARVEY SHIRLEY W/S GRANT LINDA & HARVEY	LOT 24 GREENBRIER FRONT BLOCK O LOTS 25-26 BLOCK O	418.02 184.86
842	ROMANELLO ANTHONY & TOMMI LYNN W/S	CONS: 7/44, 7/43, 7/45 & 7/46.1	591.12	3418	GWINN JUDY	NEW RIVER 1.145 ACS M/L	344.46	5726	SHIRLEY W/S GREEN MARCIA	GARAGE BLOCK Z PART OF LOT 3	166.94
843 862	ROMANELLO ANTHONY & TOMMI LYNN W/S SAMMONS LAWRENCE &	2 DWELLINGS .642 ACRE TOWER HILL	449.72 120.76	3420 3463	GWINN KENNETH & CRYSTAL W/ HANNAH FAMILY TRUST	1.18 ACRES HUMP MOUNTAIN 71 AC	351.66 832.26	5747	GUNNOE KATHERINE &	306 1/2 JAMES ROW PT LOT 3 & 4 ALL LOT 5 COMB	867.04
932	SHONDI & LESTER DOUGIE STE ESPRIT DE CORPS LLC	CONSD: 12/18 & 12/20	205.42	3464	HANNAH FAMILY TRUST	WALLOW HOLE MOUNTAIN 78 ACRES	469.66	5751	RICHARD H W/S GUNNOE RICHARD M	AC E PT LTS 8 & 9, LOTS 10-13 CONSD: 10/71 & 70 & 68A LOTS 5,6,7,8 & STRIP	1,910.10
946	STONE VICTORIA	2AC & LOT LOT 3, SEC. E,	177.14	3483	HARRAH JOHN	WALLOW HOLE MOUNTAIN 2 ACRES HUMP MOUNTAIN	72.88	5786	HARTWELL THOMAS LYNN	BLOCK Y LOTS 2-3 BALLENGEE ST	278.78
947	STONE VICTORIA	CHEROKEE STRIP LOT 4, SEC. E, CHEROKEE STRIP	71.06	3614	KENNEDY JEREMIAH 100% 2/3 LIFE GILL SELINA	2.598 ACRES SURVEY C-90A	294.70	5787 5800	HARVEY ERIC M & SANDRA R & ULRICH AUDRA J W/S HEATH MARION H	LOTS 1 & 2 FOX & MCCOLL ADDN (H.T.) LOT A	47.48 111.54
950	SWANSON BETTY WALTHALL	LOT 8 APPROX 10.84 A BRADSHAW RUN	140.02	3709	1/3 LIFE ON HOUSE LILLY GLENN &	1 ACRE	96.32	5800	HEATH MARION H	THOMPSON HILL LOT B	631.82
1036 Total Far	WALLS RICHARD D & MICHELLE W/S 01-FOREST HILL	57.29 ACRES WHEEL RUN	584.77 6,843.55	3710	JOANN W/S LILLY GLENN D & JOANN C & AMANDA L POWER W/S	LITTLE MEADOWS 10.1 ACRES M/L LITTLE MEADOWS	768.36	5851	HUME GEORGE R & SUE B	THOMPSON HILL BLOCK X PART OF LOT 4	565.92
Total For	02-GREE TAXPAYER	NBRIER LEGAL	TOTAL	3719 3732	LINGO LISA M LORTON BERTHA & J C	19.46 ACRES "SURF" 1 ACRE 80 POLES	709.12 66.82	5860	ISNER DAVID WESLEY & KIMBERLY B W/S	BALLENGEE ST BLOCK C LOTS 1-2-3	67.66
<b>TICKET</b> 1329	NAME	<b>DESCRIPTION</b> 1/2 LOT GBR. RIVER HILLS	DUE 158.94	3733	"ESTATE" LORTON BERTHA & J C "ESTATE"	MEADOW CREEK 120 POLES	60.76	5861	ISNER DAVID WESLEY & KIMBERLY	BLOCK 6 LOT 3 10TH AVE	98.14
1334	LLC ADKINS BRANDON M	86.5X25 6 A. M/L. TUG CREEK	150.26	3735	"ESTATE" LOUDERMILK LAWRENCE & ROSELEE W/S	LITTLE MEADOWS 13 ACRES AND 112 POLES NEW RIVER HILLS	186.82	5862	J&D PROPERTIES LLC	BLOCK P LOT 5 TEMPLE ST 516 TEMPLE	583.22
1350 1362	ADKINS JACKIE JOE ADKINS SHAWN & FOX	CONSD: 10/11.1 & 10/12.1 1LOT & STRIP& H.T. 6.62 ACRE NEW RIVER HILLS	297.32 485.32	3736	LOUDERMILK LAWRENCE & ROSELEE W/S	HUMP MOUNTAIN	58.00	5863 5864	J&D PROPERTIES LLC	BLOCK P LOT 6 522 TEMPLE STREET BLOCK P P/O LOTS 10-11-12	593.92 555.20
1427	CANDICE BENNETT ORA FLORENCE	150X235, BIG CREEK	216.32	3740 3769	LOWERY JAMES T & BEA A W/S MARTIN VANESSA DAWN	14 ACRES KEENEYS KNOB 2 ACRES & 81 POLES	379.74 381.16	5865	J&D PROPERTIES LLC	312 6TH AVE 1/2 OF 14 MIDDLE HINTON	328.82
1524 1537	CISCO PEGGY COLLINS YVONNE	3 ISLANDS NEAR MOUTH OF WOLF CREEK	175.50 499.94	3785		2.12 ACRES LICK CREEK	609.86	5912	KEATON HARRY LEE & REGINA W/S	112 MAIN SOCCER HOUSE STRIP, CEDAR AVENUE 92.62X4'8 1/2"X98X4'8 1/2"	51.60
1550	CORNERSTONE FAMILY SERV OF WV GREENBRIER	2 A. FOREST HILL ROAD 15.15 ACRES "PLAT 55-358" GREENBRIER RIVER	499.94 285.00	3811	MCKINNEY DAVID	1.97 ACS M/L LAUREL CREEK	99.76	5979	LILLY EDWARD	822 TEMPLE BLK 4 LOT PO 6	119.58
1567	CEMETERY COX GARNET	38 1/2 A. NEW RIVER HILLS	656.64	3822 3874	MEADOWS ANNE J MILLER JEFFREY P &	1 LOT 118 X 103 MEADOW CREEK HUMP MT	94.96 170.26	6017	LITTLEJOHN MICHAEL T	BLOCK 4 PART OF LOTS 11-12 FRONT STREET & BALLENGEE	
1603 1662 1674	DARRAH JAN FOX DAVID J G B P ACQUISITION INC	2.48 A. NEW RIVER HILLS 67.5 ACRES NEW RIVER HILL 2.34 ACRES NEAR	170.52 S 420.76 118.12	3944	PAMELA G W/S MYERS ROBERT W & BUFFY	8.83 ACRES SURVEY C-58C 60.61 ACRES	1,075.16	6034 6055	LORENZ JOEL MANN AMY R	BLOCK F P/O LOT 7 SUMMERS ST 1 LOT 50X50	483.32 114.22
1819	GREENBRIER CEMETERY HOLLAND THOMAS C &	GREENBRIER CEMETERY 2 A. BIG CREEK	209.84	3945 3946	MYERS ROBERT W & BUFFY M W/S MYERS ROBERT W &	14.90 ACRES 25.6 ACRES	176.72 293.56	6067	MANSFIELD JOHNNY WAYNE	SUMMERS ST 1 LOT 80X104 MAXWELL	1,056.14
1959	TERESA W/S MARTIN VANESSA	80 P. GOOSE NECK TURN	65.00	3940	BUFFY M W/S MYERS ROBERT W &	40 ACRES	451.40	6082 6111	MARTIN VANESSA MAXWELL SHANNON J	ROAD & 10' RIGHT OF WAY CAR 5 A. GOOSE NECK TURN 0.16 ACRE WEST END	411.00 244.18
2009 2010	MEADOWS ICIE VIOLET "LIFE" ETAL MEADOWS ICIE VIOLET	<ul><li>5.5 A. LITTLE WOLF CREEK</li><li>9 ACRES LITTLE WOLF CREE</li></ul>	107.90 K 141.02	3948	BUFFY M W/S MYERS ROBERT W &	6.75 ACS M/L	131.08	6115	MCBRIDE ERICA M	69.5 X 136 BLOCK H LOTS 3-4	444.60
2015	"LIFE" ETAL MEADOWS MICHAEL	D94 PG 159 1 ACRE LITTLE WOLF CREEK	78.12	3973	BUFFY M W/S NORTHERN DUSTIN L	1/10 OF AN ACRE LAUREL CREEK	354.70	6116	MCBRIDE WILLIAM JAY &	MILLER AVE BLOCK F LOTS 15-16	576.40
2060		HOUSE TRAILER 36 ACS 80 POLES COAL ONLY	46.54	3980	OHIO VALLEY UNIVERSITY INC	14 ACS COAL ONLY	46.54	6122	KATHY L W/S MCGUIRE DENNIS R	MILLER AVE BLOCK 2 P/O LOTS 5-6 4TH AVE	73.02
2061	OHIO VALLEY UNIVERSITY INC	13 ACS 84 POLES COAL ONLY	46.54	3981 3982	OHIO VALLEY UNIVERSITY INC OHIO VALLEY	17 ACRES COAL ONLY 66.5 ACRES	46.54 47.90	6123 6125	MCGUIRE DENNIS R MCGUIRE SARAH	LOT 11 JAMES STREET PART LOTS 7-8 BLK X	401.96 194.94
2062 2063	OHIO VALLEY UNIVERSITY INC OHIO VALLEY UNIVERSITY	2 ACS 40 POLES COAL ONLY 10 ACS 48 POLES	46.54 46.54	3983	UNIVERSITY INC OHIO VALLEY	COAL ONLY 1 ACRE	46.54	6143	MEADOR DONALD	4TH AVE LOT 76 FAYETTE ST	106.38
2003	INC	COAL ONLY 10 ACS 48 POLES	46.54	3984	UNIVERSITY INC OHIO VALLEY UNIVERSITY INC	COAL ONLY 27 ACS 120 POLES COAL ONLY	46.54	6155 6159	MEADOR DONALD &	1 LOT (GREENBRIER FRONT) PART LOT 3-13TH AVE &	806.90 56.96
2065	INC OHIO VALLEY UNIVERSITY INC	COAL ONLY 24 ACS 30 POLES COAL ONLY	46.54	4002	PATTERSON CLYDE W	2.50 ACRES LAUREL CREEK 363 SOURWOOD MOUNTAIN RO		6163	PATRICIA W/S MEADOR DONALD & PATRICIA W/S	TEMPLE ST. BLOCK R PART OF LOT 7 3RD AVE	811.02
2066	INC OHIO VALLEY UNIVERSITY INC		46.54	4078	REDDEN BASIL & KRISTA ETALS	1 ACRE LITTLE MEADOWS "FEE"	292.48	6165	MEADOR DONALD K	PART OF LOT MAIN ST 24X125	474.04
2067	OHIO VALLEY UNIVERSITY INC	9 ACS 10 POLES COAL ONLY	46.54	4127 4130	RICHMOND JOHN A (EST. "FEE") RICHMOND JOSEPH H	298.14 ACRES M/L 2 NEW RIVER HILLS CONSD: 3/26,27,28,29,29.1,25	2,591.56 418.94	6170	MEADOR DONALD K & PATRICIA A W/S	PART LOT 79 MAIN ST	323.48
2068 2069	INC	15 ACS COAL ONLY 22 ACS 80 POLES	46.54 46.54	4156	RICHMOND RUTH CAROL	112 ACRES 1 HSE LAUREL CREEK	752.60	6233 6246	MITCHELL EUGNE H III & ROOKSTOOL JENNIFER L W/S MONTI ANDREW S	1 LOT UNION ST BLOCK J LOT 2	250.16 515.24
2009	INC	COAL ONLY 5 AC 40 POLES	46.54	4417 4419	STIFFLER STEPHANIE & TONY W/S STIFFLER TROY &	1/2 ACRE APPROX. MEADOW CREEK 1 LOT SURFACE	548.64 414.70	6314	NEELY NANCY	406 SUMMERS STREET BLK F LOT 10	53.44
2086	INC PARKER DONALD JR &	COAL ONLY CONSD: 4/52.9 & 7/59.34	2,758.72	441)	STEPHANIE & ELLISON LORI W/S	MEADOW CK	414.70	6372	PACK ARTHUR EST	SUMMERS ST PART LOT UPPER HINTON	83.72
2099	PATRICIA W/S PEGRAM DOROTHY M & ROSCOE MCVE	352.21 ACS& MINERALS 1/2 OF LOT 3, LOT 5, LOT 4 GBR. RIVER	189.44	4420	STIFFLER TROY D	1 LOT, MEADOW CREEK	88.44	6373	PACK CHRIS & JUANITA MCCRAY W/S	BLOCK X LOT 9 50 X 140 BALLENGEE ST	90.74
2100	PEGRAM RUSSELL L & DOROTHY	LOTS 1-2 & 1/2 OF 3 GREENBRIER RIVER	224.20	4421 4423	STODDARD ALBERT H JR & IREDA MAE W/S STONE BARBARA K	131.7 ACRES, NEW RIVER HILLS 6.01 ACRES MEADOW CREEK	722.40 393.42	6392	PARKER ROBERT & GLENNA W/S	1 LOT 155 RIVERVIEW	226.26
2121 2164	PRINCE JOSEPH & CHRISTINA W/S ROLLINGS CHRISTOPHER &	BIG CAVE HOLLOW 8 ACRES 75 ACRES M/L	245.14 1,491.18	4425	STONE JAMES O & BARBARA KAY W/S	TRACT 6, 6,740 SQ. FT. MEADOW CK	78.12	6406 6407	PEDEN OLIVIA PEDEN OLIVIA	1 STRIP ACROSS FROM LOTS 8-9 RIVERSIDE DRIVE BLOCK D LOTS 8-9	111.54 635.12
2164	COLSON REYNA W/S STONE D MELINDA &	POWLEYS CREEK LOT 2 WIGGINS S/D	1,491.18	4426 4432	STONE JAMES O & BARBARA KAY STOWERS GREGORY P	HUMP MTN.(BASEMENT & OUT E		6422	PERRINE WILLIAM H &	CENTRAL AVE PART LOT 25 MAIN STREET	524.52
2358	BILLINGS ANN WARD RANDALL "LIFE"	CONS: 1/13 & 2/15	227.36	4432 4433	STOWERS GREGORY P STOWERS GREGORY P	13.51 ACRES NEW RIVER HILLS 3.81 ACRES	157.58 85.00	6440	SHIRLEY R W/S PITZER CHARLES HOWARD	9077 SQUARE FEET Block 8 P/O Lot 11	333.38
2359 2377	DRESSLER STEPHANIE WARD RONNIE LEE JR WHEELER HAROLD J &	17 ACRES 5 A. 102 P. GBR. RIVER HILLS 6.11 ACRES	87.08 424.46	4434	STOWERS GREGORY P	LAUREL CREEK 24.449 ACRES	285.28	6441	JR & MELISSA DAWN W/S PITZER CHARLES HOWARD JR & MELISSA DAWN W/S	11TH AVE Lot 25' X 50' P/O Lot 12	79.62
2407	SHERRI W/S WILLIAMS JAMES	ELK KNOB 9.217 ACRES M/L	424.46 131.48	4437 4472	STROMSKE DAVID M THOMAS ADAM W &	LAUREL CREEK 12.67 ACRES M/L 2.21 ACRES	369.72 146.40	6477 6478	PULLEN DAVID DUANE PULLEN DAVID DUANE	LOT 6 QUESENBERRY FARM LOT 7 QUESENBERRY FARM	344.70 116.90
2408	CLIFFORD JR & BRENDA SUE WILLIAMS MARK SHANE	NEAR NEW RIVER BRIDGE 1 ACRE	406.82	4537	ELIZABETH A W/S VANDALL RICKY	1.087 ACRES, LITTLE MEADOWS	S 61.56	6489 6503	REAL ESTATE BIZ LLC REID WILLIAM S &	1/2 ACRE LOWER TOWN BLOCK I PART OF LOT 6	56.96 287.44
Total For	02-GREENBRIER 03-GREEN		11,048.84	4538 4559	VANDALL RICKY W WALKER DANA &	1 LOT, 1800 SQ. FT. 7.937 ACS M/L	57.14 132.34	6503 6544	REID WILLIAM S & PATRICIA A W/S ROGERS PAUL & TAMMY	3RD AVE 1 LOT	287.44 127.60
TICKET	TAXPAYER	SULPHUK LEGAL DESCRIPTION	TOTAL DUE	4582	CAROLYN W/S WARD CHARLES A & CAREY M	LITTLE MEADOWS 0.99 ACS (SURVEY) LAUREL CREEK	175.10	6595	SEARS RONALD W &	SUMMERS ST PART OF LOT 6 50X40.5	375.38
2630 2631	ADKINS JAMIE ADKINS JAMIE	3 A 110 P NEW RICHMOND 2 A	88.44 60.76	4634	WARD OLIVER JENNINGS	21/2 ACRES LAUREL CREEK 2.5 ACS M/L	262.98	6652	CRYSTAL G SRINIVASAN ELIZABETH MORRISS	9TH AVE BLOCK 3 PART OF LOT 6 8TH AVENUE	683.12
2632 2633	ADKINS JAMIE ADKINS JAMIE	NEW RIVER HILLS 1 A NEW RIVER HILLS 1 LOT	168.44 51.06	4635 4636	WARD RANDALL R & JACQUELINE M W/S WARD RANDALL R &	PENTECOST CHURCH LOT 10 AC. M/L LAUREL CREEK	97.14 194.96	6666	STODDARD JAMES C & MABEL M	1 LOT MAIN ST 50X104	53.44
2655 2664	ANDREWS EDITH M & MEADOWS RANDY &	PARCEL 2-A0.08 ACRES LITTLE MEADOWS	51.06	4656	JACQUELINE M W/S WEST VIRGINIA TIMBER LLC	92 ACRES AND 47 POLES	194.96	6712 6713	THOMAS ERIC & MELISSA KAY W/S THOMAS ERIC J &	15.24 ACRES NEAR CEMETARY ROAD 1 LOT 3 A NEAR TOWN	286.60 112.98
2682	RAMONA W/S AYERS ACIE & PHYLLIS "LIFE" & ETALS	2 ACRES LAUREL CREEK	140.02	4678	WHITT ROBERT & DREMA	LAUREL CREEK 133 ACRES, 1 LAUREL CREEK	1,755.90	6714	MELISSA KAY W/S THOMAS ERIC JAMES	PART LOT AVIS	91.56
										(Continued On Ne	ext Page)

5



Wednesday, October 11, 2023

Скет	04-HINTC TAXPAYER NAME		TOTAL DUE	TICKET 10215	NAME BARBER TIMOTHY M & ANN E W/S	DESCRIPTION TRACT PARCEL#17(9.892AC) "SURF"	<b>DUE</b> 223.38	TICKET 12400	NAME COLEMAN JEFFREY	DESCRIPTION 1 LOT 380 X 100 HUNGARTS CREEK	4
ICKET 329	NAME WHITT WORLEY SHERRY M		DUE 902.90	10259	BLANKENSHIP NICK & TESHEA W/S	0.47 ACRES ROCK RIDGE RESORT	457.32	12401	COLEMAN JEFFREY	1.03 ACRES HUNGARTS CREEK "SURF"	2
07	YANCEY SANDRA TREADWAY	BLOCK J LOTS 10-11-12 52 X 150 4TH AVE		10260	BLANKENSHIP NICKY DBA VILLAGE AT ROCK RIDGE	2.32 ACRES ROCK RIDGE WASTE TREATMENT	152.88	12402 12403	COLEMAN JEFFREY & DORIS JEAN W COLEMAN MARSHALL &	2 ACRES HUNGARTS CR 88.82 AC - RESURVEY	3
tal For	04-HINTON CORP. 05-JUMPIN	G BRANCH	,727.72	10261	BLANKENSHIP NICKY DBA VILLAGE AT	0.070 ACRES ROCK RIDGE	217.32	12403	ETALS COLEMAN MARSHALL	LOG HOUSE POWLEYS CREEK 0.37 ACRES HUNGARTS CREEK	ζ
	TAXPAYER NAME	DESCRIPTION	DUE	10263	ROCK RIDGE BLANKENSHIP NICKY DBA	POOL .75 ACRES	1,027.82		PHILLIP & BYRD-COLEMAN MARIE A W/S	•	
3	ADKINS ANDREA ADKINS JENNIFER	WILL DODD RD	239.76 144.20	10264	VILLAGE AT ROCK RIDGE INC	ROCK RIDGE	114.50	12405	COLEMAN MARSHALL PHILLIP & BYRD-COLEMAN		9
9	ADKINS JENNIFER	JUMPING BRANCH	144.20	10264	BLANKENSHIP NICKY R DBA VILLAGE AT ROCK RIDGE INC	1.0341 ACRES ROCK RIDGE	114.50	12410	MARIE A W/S COMER ANITA	HUNGARTS C LOTS 1-5 RIVERSIDE REST 2 BLK 2	
)	ALDERMAN ELMO RAY SR	JUMPING BRANCH LOT 2 OR .20 ACRES	57.14	10265	BLANKENSHIP NICKY R	0.52 ACRES VILLAGE AT ROCK RIDGE	3,082.34	12411	COMER ANITA	BLOCK 6 LOTS 1 THRU 5 S/D II RIVERSIDE REST	I
;	ANGEL Z JASON	JUMPING BRANCH 0.055 ACRES	52.88	10276	BOWLING RICHARD & SANDRA	2.13 ACRES "SURF" PIPESTEM WATERS	1 372.48	12412	COMER ANITA	BLOCK 6 LOTS 6 THRU 10 RIVERSIDE RESI II HOUSE TRL	L
	ANGELL ZINA & CATHY W/S		702.58	10277	BOWLING ROBERT J	31.68 ACRES TALLERY MOUNTAIN	265.00	12502	CROUSE DAN & JOHNNY & STEPHEN W/S	64.861 ACRES GRIFFITH CREEK SURVEY CABINET C-35B	
	ANGOTTI JAYNE & ETALS BANTHER JACKIE & PHYLLIS	JUMPING BRANCH PART OF LOT MADAMS CREEK	50.26 264.20	10318 10335	BURDETTE SHAWN M & KRYSTLE A W/S BUTLER SALLY	LOT #4 BLK 1 SEC 2 PIPESTEM VILLAGE	378.14	12576	DAVIS JASON	1.01 ACRES LOT B GREENBRIER RIVER	
	W/S BANTHER JACKIE & PHYLLIS	HINTON BY-PASS	868.64	10335 10364	CJ BRYANT CO	3.80 ACRES ISLAND CREEK 1.15 ACRES PIPESTEM WATERS	161.30 1,240.96	12620 12628	DILLON DREMA DIXON RACHEL M	2 ACRES M/L LOT 182 OR .23 AC (50 X 200)	
	W/S BARKER JESSICA	HINTON BY-PASS 86 ACRES LITTLE BLUESTONE		10369	COLANERO GLENNA FARLEY	TRACT A 1.61 ACRES PIPESTEM CREEK	807.00	12629	DIXON RACHEL M	LOT 183 OR .28 AC (60 X 200)	
	WILLIFORD & JENNIFER MCCREERY BAYLOR			10417	CROWE BOBBY & BETTY W/S	20 ACRES 1/3 INT EACH (1 H.T PART OF TRACT#1 PIPESTEM	WATER	12640 12672	DOSS LISA EGGLESTON LILLY	LOT 29 OR 10310 SQ FT 3.25 ACRES	
	BARKER JESSICA WILLIFORD & JENNIFER	136 ACRES LITTLE BLUESTONE	67.22	10446	DOYLE CATHERINE A	359.3875 ACRES MORE OR LES ISLAND CREEK		12693	ELLIS MARTHA	GRIFFITH CREEK LOT 30 WILLIAMS S/D	
	MCCREERY BAYLOR BENNETT ERNEST	1.68 ACRES MADAMS CREEK	259.76	10494 10561	FARLEY PATTY GARCIA JOE & BRENDA W/S	TRACT B 4.76 ACRES PIPESTEM CREEK 3 38 AC PIPESTEM WATERS	98.00 170.40	12800	FOX MICHAEL & LORA W/S	HOUSE TRAILER LOT 17 BIG BEND BEECHES GREENBRIER SPRINGS	
	BENNETT ERNEST WAYNE		105.82	10562	GARCIA JOE & BRENDA W/S		89.72	12802	FOX RANDALL D & REBECCA A W/S	1.883 ACRES GREENBRIER RIVER HILLS	
	BIRD TERESA J & HUBER MARY E W/S		273.70	10563	GARCIA JOSEPH RUDOLPH & BRENDA L "SURF" W/S	LOT 8 N. L. LILLY S/D	326.82	12873	GILL DANNY L & FRIEDERIKE W/S	LOT 2 TUNNEL HILL	
	BIRD TERESA J & HUBER MARY E W/S	0.135 ACRES	87.64 123.38	10594	GRIMMETT PATTY ANN & BLANKENSHIP MCKENNA D		290.66	12874	GILL DANNY L & FRIEDERIKE W/S	0.93 ACRES TALCOTT 1 LOT	
	BIRD TERESA J & HUBER MARY E W/S BLACK GOLD GROUP LTD	0.294 ACRES 2 ACRES 152 POLES	57.14	10755	JOHNSON THELMA FURROW	5526 SQ FEET LOT 3 EDWARDS S/D	394.70	12875 12907	GILL ERNEST & TRESSIE GORE DEAN	CONSD: 18/43 & 18/41 BIG BEND 18 ACRES HUNGARTS CREEK	
	BOWLING ALBERT RICHARD	MADAMS CREEK	448.08	10763 10764	JUSTICE CHARLOTTE A JUSTICE CHARLOTTE A	7.47 ACRES 1/2 ACS M/L	398.94 105.82	12907	GRAGG AUSTIN L	1 ACRE 57 POLES BIG BEND TUNNEL	
	BOWLING ALBERT RICHARD		) 121.56	10836	LAYNE JAMES ERIC	LOTS #2 & 3 BLK 1 SEC 2 CONSD: 16/27.4 & 5	439.94	12939	GRAYBEAL GARY & PETTRY BETTY J	LOT 24 BLK B RIVERSIDE REST	
	& SANDRA K W/S BOWLING RICHARD & SANDRA W/S	,	282.38	10889	LILLY REBECCA A	.55 AC. PIPESTEM CREEK	143.06	12940	GRAYBEAL GARY E & PETTRY BETTY J	LOTS 47-48-49 BLK B LOTS 21-22 BLK A RIVERSIDE	
	SANDRA W/S BUCKLAND CATHERINE J CFR LAND HOLDINGS LLC	JUMPING BRANCH 1.01 ACRES COLONIAL MANOR 26 ACRES "FEE"	695.18 230.94	10959 10963	MCBRIDE JAY & KATHY MCBRIDE LOIS L	2.31 ACRES 9 AC & 100 P PIPESTEM CREEK "SURF"	398.14 109.44	12941	GRAYBEAL GARY F &	REST CAMPER LOT 22-23 BLK B RIVERSIDE REST	
	COOK DANNY LEE JR &	LITTLE BLUESTONE	230.94 198.94	10968	MCBRIDE RONALD 1/2 & JEREMY AARON 1/2	PIPESTEM CREEK "SURF" 80 POLES PIPESTEM WATERS	201.98	12978	PETTRY BETTY J GUNTER CRYSTAL & SILAS W/S	RIVERSIDE REST LOT 25 BLK B	
	CHERISH NICOLE W/S COOK RYAN C & TRUMAN	JUMPING BRANCH	130.12	11008	MEADOR JAHUE T JR & EVELYN "L MCBRIDE	PIPESTEM WATERS 1 AC PIPESTEM WATERS	353.70	13041	w/S HAMMONDS LEWIS J JR & JUDY L W/S	BACK PORTION OF 1 ACRE "H.T." GREENBRIER RIVER	
	ROSANNE COOK W/S DILLON SUE ANN	1 LOT 100 X 142 MADAMS	116.72	11075	SHARON & RITCHEY DREMA NEELY TOMMY RAY &	LOT 24, SEC. C, SUN VALLEY	75.50	13042	HAMMONS JIMMIE L & JUDY C W	LOT #32 GWINN PROPERTIES	
	FARLEY JERRIE MICHELLE		227.08	11098		LAK E, "INT. IN LAKE" 50 ACRES	46.54	13044	HAMPTON RICHARD & MARGARET	0.38 ACRES LOT #2 HOMESTEAD HIDEAWAY	
	FARLEY MELISSA WILES FISHER HANSIL W	LOT 31 OR 7.21 ACRES "SURF" OAK RIDGE S/D H.T. 50 ACRES MOUNTAIN CREEK	642.58 48.04	11147 11151	INC PETTREY RALPH H PHILLIPS BENNY E &	COAL ONLY LOT 1 EDWARDS S/D 67.64 ACRES	417.18 519.94	13173	HINTON ROSETTA "ETALS"	SURVEY C-73A 20 POLES GREENBRIER RIVER HILL	
	GILL MARGARET	11.26 ACRES 44 POLES MADAMS CR	130.12	11151	PHILLIPS BENNY E & BEULAH PHILLIPS BENNY E &	67.64 ACKES INDIAN HILLS 21.97 AC INDIAN HILLS	259.08	13186	HONAKER BRIAN ALLEN	2.68 ACRES RIVERSIDE REST	
	GILLESPIE SCARLETT & MELISSA W/S	0.83 ACRES "FEE" MOUNTAIN CREEK	88.72	11156	BEULAH PHILLIPS CAROLYN M	SURVEY 163/298 12.47 ACRES M/L	354.28	13208	HUBER CAROL & ETALS	CONSD: 25/80 & 25/81 40X49 & 40X49	
	GILLESPIE SCARLETT & MELISSA W/S	MOUNTAIN CREEK	615.58	11157	PHILLIPS CAROLYN MARIE	PIPESTEM WATERS 10 ACS & .33 ACS	333.16	13209	JOHN & KATRINA	LOTS 22 & 21 SURF GREENBRIER SPRINGS	
	GREENBRIER ALLEGHENY CONSTRUCT HARRAH EMMA E	MOUNTAIN M/L	,271.66 197.00	11205	RASNAKE STEPHANIE L	PIPESTEM WATERS 1.5 ACRES 100 A CRES DI LIESTONE HILL	199.76	13224	SHRODE W/S HUFFMAN FRANCES H &	1 ACRE M/L PT OF 2 TRACTS	
	HARVEY MICHAEL &	WHITE OAK MOUNTAIN 4 AC JUMPING BRANCH "H.T."		11218 11291	RICHMOND CLIFFORD "EST" SMITH DAVID & CYNTHIA W/S	100 ACRES BLUESTONE HILL LOTS 12 & 12A ROCK RIDGE RESORT	S 569.44 140.76	13230	FRANKLIN BAILEY LARRY BAILEY W/S HUFFMAN WILMA J	BIG BEND MOUNTAIN	
	CYNTHIA W/S HOFFMAN JOHN		324.20	11292	w/s SMITH DAVID & CYNTHIA W/S	SITE 13 BLK 2 SEC 2 PIPESTEM VILLAGE	188.44	13230 13527 13529	LEROY DIANNE LEROY DIANNE	1 ACRE TAYLORS RIDGE 2.04 ACRES	
	HURLEY HAFORD	TRACT#2 4.00 ACS "SURF" WILL DODD RD	235.92	11321	STALEY CELESTE & JEFFRIES DAVID W/S		1,838.66 BIN	13530	LEROY DIANNE "LIFE"	HUNGARTS CREEK 5.44 ACS M/L	
	JOHNSON JAMES C JR & VALERIE K	MADAMS CREEK	460.08	11322	STALEY CELESTE & JEFFRIES DAVID W/S	PIPESTEM WATERS	1,386.20	13693	COLEMAN JEFFREY N MANN DEWEY & FRANCIS	0.15 ACRES TALCOTT(NEW	
	JOYNER JOHN EDWARD JR KEY RICHARD	4.06 AC JUMPING BRANCH 0.69 ACRE "SURF" LEATHERWOOD	139.76 58.12	11323	STALEY CELESTE & JEFFRIES DAVID W/S STEVENSON DRANDON	PIPESTEM WATERS	1,553.54	13697		SURVEY). 44 1/2 POLES TALCOTT	171
	KEY RICHARD A		425.46	11335 11336	STEVENSON BRANDON SHAYNE STEVENSON BRANDON	TRACT PARCEL#6 (4.040ACS) "SURF" TRACT PARCEL#14 (4.230ACS		13699 13744	MANN JERRY S MCBRIDE KAREN & ETALS	1/2 ACRE HARRIS SETTLEMEN 1 LOT 6 BK B GREENBRIER SPRINGS	NI
	LILLY MICHAEL & ANTHONY	46.68 ACS JACK LILLY ROAD	443.24	11376	SHAYNE THE VILLAGE AT	SURF .72 ACRES ROW	123.38	13745 13786	MCBRIDE KAREN & ETALS MCGRAW LINDA C	LOT 1 GREENBRIER SPRINGS .285 ACRE HILLDALE HOMES	
	LILLY MICHAEL L LUGAR AG FRED JR	TRACT# 4 MINERALS	196.32 53.42	11377	ROCK RIDGE INC THE VILLAGE AT ROCK	PIPESTEM CREEK 0.06 ACRES LOT 14	143.38	13835	MEADOR DONALD K &	LOT C LOT 59 C PINE HILL S/D	
	MAXWELL A J III AND DAVIS ALICE WESTBROOK	88 ACS 49 POLES 40 ACRES LITTLE BLUESTONE	332.28	11380	RIDGE INC THOMPSON CHARLES C JR	ROCK RIDGE RESORT 3.4 ACS SURVEY	616.10	13836	PATRICIA W/S MEADOR DONALD K & DATRICIA A	LOT 59-B PINEHILL S/D 2	
	MEADOWS DONALD & PAMELA W/S	15,937 SQ FT LESS STRIP COTTAGE ACRES	386.42	11427	VANDALL RICKY & CROWE MISTY W/S	PIPESTEM KNOB 0.67 ACRES	309.44	13843	PATRICIA A MEADOWS BEECHER & ELIZABETH M W/S	16 ACRES HUNGARTS CREEK	
	MEADOWS KENNETH H & BARBARA W/S	LOT A-5 & A-6 2.38 AC COLONIAL MANOR ESTATES "SU	608.10 RF"	11445	WARD KATHERINE J & CECIL ANTHONY D W/S	TALLERY MOUNTAIN 10.52 ACS. TRACT A	201.84	13844	MEADOWS BEECHER & ELIZABETH W/S	7.97 ACRES HUNGARTS CREEK	
	MORRIS TONYA L	CONS: 9A/19 & 18	435.52	11462	WEATHERFORD EDITH	CONSD: 4/29 & 30 & 26 & 27 & 3 0.83A&1A&2A&80P&17A16P		13845	MEADOWS BEECHER JOHN & ELIZABETH MAY W/S	HUNGARTS CREEK	
	OHIO VALLEY UNIVERSITY INC	27 ACRES 120 POLES COAL ONLY	46.54	11463	WEATHERFORD EDITH	10 ACRES BLUESTONE HILLS	409.72	13880 13921	MEGARGEE SARAH C MILLS JEAN C	LOT #3 TALCOTT 51 ACRES 90 POLES	
	OHIO VALLEY UNIVERSITY INC OHIO VALLEY	40 ACRES COAL ONLY 9 ACRES	46.82 46.54	11492 11494	WHITE JAMES BRANDON WHITE JAMES BRANDON	2.70 ACRES M/L ROCK RIDGE RESORT 0.10 ACRES	704.12 52.88	13922	MILLS JEAN C	HUNGARTS CREEK 103.54 ACRES HUNGARTS CREEK	
	UNIVERSITY INC OHIO VALLEY	COAL ONLY 6.18 ACRES	46.54	11494	YOUNG RHONDA &	PIPESTEM 1.25 ACRES	184.06	13923	MILLS JEAN C	61 ACRES HUNGARTS CK	
	UNIVERSITY INC OHIO VALLEY	COAL ONLY 5.39 ACRES	46.54	11562	CHRISTINE A SUMNER YOUNG RHONDA &	INDIAN RIDGE .11 ACRES INDIAN RIDGE	53.70	13924	MILLS JEAN C	10 ACRES 90 POLES HUNGARTS CREEK	
	UNIVERSITY INC OHIO VALLEY UNIVERSITY INC	COAL ONLY 6.18 ACRES	46.54		CHRISTINE A SUMNER 06-PIPESTEM		25,063.26	13925	MILLS JEAN C	29 ACRES HUNGARTS CREEK	
	UNIVERSITY INC OHIO VALLEY UNIVERSITY INC	COAL ONLY 100 ACRES COAL ONLY	49.44		07-TAL taxpayer	COTT LEGAL	TOTAL	13926	MILLS JEAN C	11 ACRES HUNGARTS CREEK	
	OHIO VALLEY UNIVERSITY INC	88 ACRES 80 POLES COAL ONLY	46.54	<b>TICKET</b> 11699	<b>NAME</b> ABSHIRE DENVER W "LIFE"	DESCRIPTION 1 LOT OR .28 ACRES TALCOTT	DUE	13952 13955	MONROE GARDENS, LLC MONROE JAMES E JR	1 LOT APP 6.05 ACRES BIG BEND SHED 3/4 ACRE ROUTE #17	1,
	REAL ESTATE BIZ LLC REESE TONY R &	1 LOT 12 X 20, BEECH RUN 44.24 ACRES "SURF"	52.88 420.76	11702	STALNAKER REBECCA ANN ACORD LLOYD C & MILDRED F W/S	LOT 19 FARMSIDE	115.10	13955 13956 13957	MONROE JAMES E JR MONROE JAMES JR MONROE JAMES JR &	.55 ACRES BLUE LICK RUN 1/2 ACRE ROLLINGSBURG	
	ELIZABETH W/S RIFFE RONALD W		223.38	11705	MILDRED F W/S ADKINS ANDREA TRUSTEE	0.58 ACRE	226.82	13958	JENNIFER MONROE JAMES JR &	1 ACRE 82 POLES	
	SERDOZ ERIC Z & BETHANY A W/S	WILL DODD ROAD MINI FARM 1 : 5 ACRES ELLISON RIDGE	371.26	11706	ADKINS ANDREA TRUSTEE	0.66 ACRE "H.T."	307.64	13976	JENNIFER W/S MORGAN CHARLOTTE D	ROLLINGSBURG . 1 LOT 250 SEC 17	
	BETHANY A W/S SMITH LARRY D & RUTH A W/S "SURF"		226.48	11707	ADKINS ANDREA TRUSTEE	20.26 ACRE NEAR BIG BEND TUNNEL	568.02	13980	MORGAN STERLING NEIL & SANDRA KAY W/S	WEST ALDERSON LOTS 4-5 HOWARDS BRANCH CONS: 20/59 & 20/60	
	SPARKS CHARLES	MINERALS ON 45 ACS & 90 POLES	47.50	11730	ADKINS HOWARD ARNETT 111 ADKINS HOWARD	1 LOT TALCOTT	265.00	13986		1.92 ACRES GRIFFITH CREEK	
	SPARKS CHARLES	INT IN 12 ACS MINERALS FEE	46.54	11731 11732	ADKINS HOWARD ARNETT 111 ADKINS HOWARD	LOT 50 X 150 GREENBRIER RIVER . LOT 50 X 150	169.44 85.00	13991	MULLINS LUCAS	1.29 ACRES GREENBRIER RIVER HILLS	
	TAYLOR PAUL III & MATTHEW & ESKRA LENORA A	WHITE OAK MOUNTAIN "H.T."	192.88	11732	ADKINS HOWARD ARNETT 111 ADKINS JACKIE JOE	GREENBRIER RIVER LOT M MT PISGAH S/D	85.00 347.64	14055	OHIO VALLEY UNIVERSITY INC	60 ACRES COAL ONLY	
	TAYLOR PAUL III & ETALS TINSLEY MARY ELIZABETH	1 ACRE WHITE OAK MOUNTAIN (SURF) 8.32 ACRES	1 76.32 118.94	11736	ADKINS JACKIE JOE	TALCOTT BLUE HSE 1 ACRE & 5 POLES	206.82	14056	INC	77 ACRES 80 POLES COAL ONLY 17 ACRES	
	VELLINES W E EST	SURVEY C-75	118.94 139.76	11758	AKERS DONNA S	HOWARDS BRANCH (HT) 0.491 ACRES BALLENGEE	497.32	14057 14058	OHIO VALLEY UNIVERSITY INC OHIO VALLEY UNIVERSITY	17 ACRES COAL ONLY 50 ACRES	
	VELLINES W E EST VELLINES W E EST VIA LETHA & MATTIE O	LOT MADAMS CREEK 3 ACRES M/L	53.70 75.50	11779	ALIFF JAMES M & RITA M	1 LOT BLUE LICK	104.60	14058	INC OJEDA STEPHANIE	COAL ONLY LOTS 5-6	
	VIA LETHA & MATTIE O	MADAMS CREEK 1 LOT MADAMS CREEK	213.70	11780	ETAL ALIFF JAMES M & RITA M ETAL	1 LOT 38 POLES BLUE LICK	98.94	14106	PENNINGTON DEBORAH	AIRPORT CAMPS LOT 16 OR 16399 SQ FT	
	VIA LETHA & MATTIE O WILCOX INDUSTRIES	LOT 30X162 MADAMS CREEK HX#11 ORDERS #2 PENIN VIR GINIA	53.70 46.54	11796	E IAL AMICK ALEXANDRIA K	1 LOT 200 X 300 GREENBRIER RIVER	455.52	14154	PETREY PEGGY & ETALS	RIVERSIDE REST PT LOT 36 & 1/2 OF LOT 37	
	WILCOX INDUSTRIES INC	PENN VIRGINIA 194 ACRES MT 1 1.20 ACRES COUNTY	,002.44	11951	BERRY ALMA & FARMER FREDA	24 ACRES HUNGARTS CREEK		14173	PHILLIPS KENNETH & BRITTANY W/S	75X168.22X75X166.83 (.29ACS) 1/3 ACRE HOWARDS BRANCH	
	WILCOX INDUSTRIES INC	1.20 ACRES COUNTY 100% INST(SURF) & 1/2 INST (MI 5.32 ACS MT 1 AC COUNTY	55.36	11997	BLEVINS MARY	1.53 ACRES SURVEY	227.64	14202	BRITTANY W/S POLAND JOYCE M & RANDY GWINN	P/O LOT 9 WALKWAY BETWEE LOT 8 & 9	EN
	WILCOX INDUSTRIES INC	100% INST(SURF) & 1/2 INST(MI 6.32 ACRES JUMPING BRANCH	N	12049	BOONE WILLIAM SHANE DONNA L W/S BOUCHER JOEL & SALLY	LOTS 2-3 TALCOTT	292.06	14203	POLAND JOYCE MILLS & GWINN RANDY BLAINE	P/O LOT 9 SEC 1 BIG BEND TUNNEL	
	1/2 INST (MINS) WILCOX INDUSTRIES INC	1/2 INT MINERALS ONLY 195.20 ACRES WHITE OAK	54.38	12061 12066	BOUCHER JOEL & SALLY BOWER MIKE & CONNIE	6 ACRES 80 POLES HUNGARTS CREEK 0.509 ACRES	203.66 284.20	14227	PRUDICH GREG & "ETALS"	LOTS 61 BBB GREENBRIER SPRINGS	
	1/2 INST (MINS) WILLIAMS RESOURCES	MOUNTAIN MINERAL ONLY 0.9 ACRES OR 144 POLES MADAMS CREEK	92.06	12108	BRADLEY CASSANDRA	PENCE SPRINGS LOT 26 MCVEY	226.82	14259	REED THOMAS J & DONNA L W/S	LOT 31 FARMSIDE GREENBRIER SPRINGS	
)	CORPORATION WILLIS DONNA & ETALS	MADAMS CREEK PENN VIRGINIA HX#11 ORDERS #2	46.54			45,823 SQ FEET 1.0519 ACRES		14260 14271	REED THOMAS J & DONNA L	LOT 32 FARMSIDE GREENBRIER SPRINGS LOT 60 WILLIAMS S/D	
	WISEMAN RAY WILLIAM	62.49 ACRES MADAMS CREEK 2 CONS: 10/25.1,10/25, 10/30.1 & 10/		12109	BRADLEY CASSANDRA	1.09 ACRES LOT #27 MCVEY	196.32	14271 14301	REYNOLDS MYRA RICHMOND CHRISTY D	LOT 60 WILLIAMS S/D GREENBRIER RIVER 2.025 ACRES	
l For	05-JUMPING BRANCH 06-PIPE	20	,678.06	12132 12203	BREHM JERRY R II BURDETTE CURTIS & IFANETTE	LOT 132 BBB FARMSIDE LOT 3, 50X68.7X50X71	111.06 88.44	14301	RICHMOND CHRIST F D	CLAYTON "SURF" 17.63 ACRES	
KET	TAXPAYER NAME		TOTAL DUE	12204	JEANETTE BURDETTE CURTIS & JEANETTE	LOT 3 A 25X53.3X25X53	88.44	14332	BETTY L RICHMOND ROGER D &	18.09 ACRES	
2	BARBER TIMOTHY M & ANN E W/S	TACT PARCEL#16 (12.910ACS) "SURF"	260.76	12210	BURGESS RICHARD G & SHIRLEY A W/S	LOT 16 JOHN LEWIS DIV. 0.31 ACRE	176.53	14333	BETTY L RICHMOND ROGER DALE & BETTY L W/S	LOT (104 X 104 X 104 X 104) STONEY CREEK	
3	BARBER TIMOTHY M & ANN E W/S	TRACT PARCEL#18 (6.756ACS) "SURF"		12211 12240	BURGESS RICHARD G & SHIRLEY A W/S	0.26 ACRE LOWELL LOT 16A	135.27	14428 14478	& BETTY L W/S RUDISILL EDWARD SCOTT WILLIAM M &	STONEY CREEK 1 LOT 96, LOWELL 280X100X280X100 LOT	
4	BARBER TIMOTHY M &	TRACT PARCEL#19 (2.984)	1.1.1.1.0	10010		1.91 AC GREENBRIER	146.68	4 r=r / 0	PARSONS TAMMY S W/S	LUU12200/1100 LU1	

6

TOTAL

DUE

79.76

84.20

(Continued	I From Previous Page)										
	07-TALCOTT										
	TAXPAYER	LEGAL									
TICKET	NAME	DESCRIPTION									
14513	SHANNON JOHN W &	25' F ADDITION									
	DIANE B W/S										
14532	SHIRES GOLDIE	LOT 110 BLK 7 WEST									
		ALDERSON S/									
14533	SHIRES GOLDIE	CONSD: 1/28 29 30 35									

Total Deli	nquency This Report	162	2,665.41
<b>Total For</b>			2,665.41
	07-TALCOTT		3,888.49
	RHONDA KAY W/S	GBR. RIVER HILLS	
15251	YOPP MICHAEL A &	0.72 ACRE	194.70
15242	WYNES TIMOTHY W SR	17 ACRES CLAYTON	560.96
15241	WYNES TIMOTHY W SR	6 ACRES HUNGARTS CREEK	107.90
15232	WYNES GEORGE & ETALS	GREENBRIER RIVER 1 LOT 95 X 200	75.50
15209	WOOTEN JOHN R	LOT 300X250X200X250	103.20
15177	WOLF CREEK LODGES INC	COMB(12A/177-143-144-145-146) LOTS-1-THU-4& PO 5 & 19-THU-	
	BURDETTE CURTIS WAYNE	GREENBRIER RIVER	
15146	W/S WILLS WANDA SUE &	1 LOT 50 X 70	286.00
15116	W/S WILLIAMS JAMES & JOY	0.9 ACRE GREENBRIER RIVER	726.02
15115	WEIKLE DARRIN & JAMES WILLIAMS JAMES & JOY	TAYLOR RIDGE (H.T.) 1 LOT GREENBRIER RIVER	109.44
15014	WEIKLE PETE "LIFE"	1.5 AC.	217.32
	JULIA W/S	SPRING HOUSE RETREATS	
14991	WARNER DANNY JACK &	1.278 ACRES LOT # 17	247.22
14977	WARD KATHERINE JOANN	12.95 ACRES FARRELLS EDDY	681.56
11710	"LIFE" & MICHAEL KEITH	PAT BALL ROAD TALCOTT	175.50
14910	TYREE DERRICK MICHAEL	LOT 50 X50	195.50
14907	TYLER JOYCE PRITCHARD	LOT 11 WILLOW BEACH CAMP	
14907	TAMMY TYLER JOYCE PRITCHARD	LOT 10 WILLOW BEACH CAMP	122 70
14896	TRIVETT BILLY JOE &	LOT 4 HILLDALE LOTS	113.56
14866	TILDEN PETER JEFFREY & ET ALS W/S	97.13 ACRES M/L HUNGARTS CREEK TRACT A	230.20
14783	TABOR ERIC S	1.29 ACRES	301.58
14731	STONE LEE ROY	.76 ACRE HOWARDS BRANCH	169.72
	LISA A W/S		
14676	STALNAKER REBECCA A &	.6 ACRE GREENBRIER RIVER	78.12
14675	STALNAKER REBECCA A & LISA A "LIFE"	1 ACRE 98 POLES GREENBRIER PARSONAGE	232.88
14675	ELEANOR G W/S	CREEK	<b>222</b> 0/
14673	STALNAKER DANA L &	TALCOTT, NEW SURVEY 15.64 ACRES HUNGARTS	209.92
14608	SMITH KATRINA G	RIVE ESTATES 0.60 ACRE, PART LOT D,	225.00
14382	HAYNES ANNA M	LOTS 146 & 147 GREENBRIER	208.04
14582	BONITA W/S SLATER KIMBERLY D &	MCVEY SURVEY CONS 6A/8 & 6A/9	268.04
14553	BONITA W/S SIENKIEWICZ CHRIS &	LOT #37 (45622 SF)	398.14
14552	SIENKIEWICZ CHRIS &	LOT #36 MCVEY	358.94
14533	SHIRES GOLDIE	CONSD: 1/28,29,30,35,37,38,39, 1 LOTS:94,95,96,100,102,103,104,	,010.4

Any of the aforesaid tracts or lots, or part thereof or an undivided interest therein, may be redeemed by the payment to the undersigned sheriff (or collector) before certification to the 17 Auditor, of the total amount of taxes, interest, and charges due thereon up to the date of redemption by credit card, cashier's check, money order, certified check or United States cur rency. Payment must be received in the tax office by the close of business on the last busine 20 day prior to the certification.

After certification to the Auditor, any of the aforesaid tracts or lots may be redeemed by an rson entitled to pay the taxes thereon at any time prior to the sale by payment to the Audito 23 of the total amount of taxes, interest, and charges due thereon up to the date of redemption Given under my hand this 1st day of September, 2023 s/ Justin L Faris

Sheriff & Treasurer of SUMMERS County

### **LEGAL NOTICE**

### **TRUSTEE'S SALE OF** VALUABLE REAL ESTATE

The undersigned Substitute Trustee, by virtue of the authority vested in him by that certain Deed of Trust, dated October 27, 2006, and duly recorded in the Office of the Clerk of the County Commission of Summers County, West Virginia, in Document No. 132046, in Book No. 228, at Page 153. Martha L Dodd did convey unto Tommy J Dixon, Trustee(s), certain real property described in said Deed of Trust; and the beneficiary has elected to appoint Seneca Trustees, Inc., as Substitute Trustee; and default having been made under the aforementioned Deed of Trust, and the undersigned Substitute Trustee having been instructed by U.S. BANK NATIONAL ASSOCIATION, NOT IN ITS INDIVIDUAL CAPACITY, BUT SOLELY AS INDENTURE TRUSTEE FOR LEGACY MORTGAGE ASSET TRUST 2021-GS4 to foreclose thereunder, will offer for sale at public auction at the front door of the Summers County Courthouse in Hinton, West Virginia, on

reservations which may be a matter of record in the aforesaid Clerk's Office or visible upon the ground, all prior liens and encumbrances, including, without limitation, liens for real estate taxes, incinerator, sanitary and sewer charges. The purchasers at the sale shall be responsible for paying the recording costs and also the tax on the privilege of transferring real property (the cost **ADMINISTRATOR:** of the tax stamp to be affixed to the deed). The purchasers shall be responsible for payment of all real estate taxes. The subject property will be sold in "AS IS" condition. The Substitute Trustee shall be under no duty to cause any existing tenant or person occupying the subject property to vacate said property. TERMS: \$4,000.00 in cash Fiduciary Supervisor of Sumand/or certified funds as deposit at the time of sale with the balance due and payable within 30 days of the day of sale.

Street, Suite 100, Hinton, WV 25951-0097. Any person seeking to impeach or establish a will must make a complaint in accordance with the provisions of West Virginia Code § 41-5-11 - 13. Any interested person objecting to the qualifications of the personal representative or the venue or jurisdiction of the court, shall file written notice of an objection with the County Commission through the Summers County Fiduciary Supervisor's office within 60 days after the date of the first publication or within 30 days of the service of the notice, whichever is later. If an objection is not filed timely, the objection is forever barred. Any person interested in filing claims against an estate must file them in accordance with West Virginia Code § 44-2 or 44-3A.

Settlement of the estates of the following named decedents will proceed without reference to a fiduciary commissioner unless within 60 days from the first publication of this notice a reference is requested by a party of interest or an unpaid creditor files a claim and good cause is shown to support reference to a fiduciary commissioner. First Publication Date: Wednesday, October 4, 2023 Claim Deadline: Sunday, December 3, 2023 ROBERT OF: ESTATE GEORGE STATLER EXECUTOR: RICHARD H. HARRIS III ESTATE OF: BRITT J. POL-LARD **EXECUTOR:** BILLY RAY POLLARD ESTATE OF: JANICE ANN LILLY CO EXECUTOR: RONALD K. LILLY CO EXECUTOR: RICHARD K. LILLY ESTATE OF: MIKEL LENN SARGENT **ADMINISTRATOR:** ROGER LEE SARGENT SR. ESTATE OF: RICKY H. EVERTS ADMINISTRATRIX: MAR-GARET A. EVERTS ESTATE OF: RALPH HOW-ERTON JR. **ADMINISTRATRIX:** ELEA-NOR ANN HOWERTON ESTATE OF: RUTH A. MATHENY ADMINISTRATOR: JERE-MY BRAG ESTATE OF: DONNA LYNN TABOR ADA

SUE BARKER ESTATE OF DWAYNE RUFF EXECUTRIX: VIOLET A. BURDETTE

CRETE SLAB ON FABRICAT- tion, Division of Purchasing, ED STEEL GIRDER

DBE GOAL: 7% OF CON- 5A, Article 3, Section 12 of TRACT BID AMOUNT. BID- the West Virginia Code. All DER MUST PROVIDE WRIT- contractors submitting bids TEN ASSURANCE OF MEET- on project(s) must submit ING GOAL ON FORM IN electronically with their bid a PROPOSAL. **REMARKS:** 

Proposals will be received bid, whichever is greater. from prequalified and West must submit electronical- able on www.bidx.com. ly with their bid a Proposal ever is greater.

and the date that proposals ation for an award. will be received and publicly (11,18oc) opened will be available on www.bidx.com.

The West Virginia Department of Transportation Division of Highways hereby notifies all bidders that it will affirmatively ensure that in any contract entered into pursuant to this advertisement, will be afforded full opportunity to submit bids in response to this invitation and will not be discriminated against on the grounds of race, color, religion, sex or national origin in consideration for an award. (11,18oc)

> WEST VIRGINIA **DEPARTMENT OF**

sor's Office at 120 Ballengee STRUCTURE STEEL: CON- Department of Administra- tion of this notice a reference in accordance with Chapter Proposal Guaranty Bond for \$500.00 or 5% of the total The West Virginia Depart-

Virginia licensed contractors ment of Transportation Divionly except that on Feder- sion of Highways reserves the al-Aid Projects a contractors' right to defer, delay or postlicense is not required at time pone the date for receiving of bid, but will be required be- and publicly opening proposfore work can begin. Registra- als for any project designated tion is required with the De- in this advertisement, withpartment of Administration, out the necessity of renew-Division of Purchasing, in ac- ing such advertisement. The cordance with Chapter 5A, Ar- deferment, delay, postponeticle 3, Section 12 of the West ment, and the date that pro-Virginia Code. All contractors posals will be received and submitting bids on project(s) publicly opened will be avail-

The West Virginia Depart- IN RE: PETITION OF: Guaranty Bond for \$500.00 ment of Transportation Dior 5% of the total bid, which- vision of Highways hereby notifies all bidders that it The West Virginia Depart- will affirmatively ensure that ment of Transportation Divi- in any contract entered into sion of Highways reserves the pursuant to this advertiseright to defer, delay or post- ment, minority business enpone the date for receiving terprises will be afforded full and publicly opening propos- opportunity to submit bids als for any project designated in response to this invitation in this advertisement, without and will not be discriminatthe necessity of renewing such ed against on the grounds of advertisement. The defer- race, color, religion, sex or ment, delay, postponement, national origin in consider-

#### NOTICE OF **ADMINISTRATION TO CREDITORS, DISTRIBU-TEES & LEGATEES**

Notice is hereby given that the following estates have been opened for probate in minority business enterprises the Summers Fiduciary Supervisor's Office at 120 Ballengee Street, Suite 100, Hinton, WV 25951-0097. Any person seeking to impeach or establish a will must make a complaint in accordance with the provisions of West Virginia Code § 41-5-11 – 13. Any interested person objecting to the qualifications of the personal representative or the venue or jurisdiction of the court, shall file written notice of an objection with the County Commission through the Summers County Fiduciary Supervisor's office within 60 days after the date of the first publication or within 30 days of the service of the notice, whichever is later. If an objection is not filed timely, the objection is forever barred. Any person interested in filing claims against an estate must file them in accordance with West Virginia Code § 44-2 or 44-3A. Settlement of the estates of the following named decedents will proceed without reference to a fiduciary commissioner unless within 60 days from the first publica-

is requested by a party of interest or an unpaid creditor files a claim and good cause is shown to support reference to a fiduciary commissioner.

**First Publication Date:** Wednesday, October 11, 2023 Claim Deadline: Sunday, December 10, 2023

ESTATE OF: SHIRLEY JANE BOLAND **EXECUTOR:** MITCHELL

BOLAND

Subscribed and sworn to before me on October 3, 2023

Donald R. Basham Jr. Summers County Fiduciary Supervisor (4,110c)

### IN THE CIRCUIT COURT **OF SUMMERS COUNTY,** WEST VIRGINIA

**CIVIL ACTION NO:** CC-45-2023-P-22

**Brandy Lea McPherson** for change of name to Brandy <u>Lea Graft</u> NOTICE OF

### CHANGE OF NAME

Notice is hereby served in accordance with Chapter 48, Article 5, Section 1 of the Code of West Virginia of the intention of Brandy Lea McPherson to change her name from Brandy Lea McPherson to Brandy Lea Graft. The Petitioner will appear in person before the Judge of the Circuit Court of Summers County, West Virginia, in accordance with the petition, on the 17th Day of November, 2023, at 1:45 p.m. or as soon thereafter as the same may be heard in support of the petition for change of name and anyone having any objection to any such change of name as set forth in this notice may appear on said date and make proper objections thereto. The date of hearing may be rescheduled without further notice or publication.

Entered by the Clerk of said Court October 2, 2023.

/s/ Stacy D. Ford STACY D. FORD Clerk of Court (110c)



One Bedroom, Section 8 Apts. Elderly 62+ Handicapped or Disabled. All Utilities Included. On site laundry facilities.

November 6, 2023 at 10:00 AM

the following described real estate, together with its improvements, easements and appurtenances thereunto belonging, situate in 05 - Jumping Branch District, Summers County, West Virginia, and more particularly described as follows:

All that certain property situated in the District of Jumping Branch, County of Summers and State of West Virginia, containing 3 acres, more or less, being more fully described in a Deed Volume 208 and page 397, Map #6 and Parcel #s 8.1 and 12.

Tax Map or Parcel ID No.: 6-8.1, Tax Map or Parcel ID No.: 6-12

At the time of the execution of the Deed of Trust, this property was reported to have an address of: HC 80, Hinton, WV 25951.

The referenced real estate will be conveyed with no covenants of warranty, and subject to all covenants, restrictions, easements, rights of way and

FEDERAL TAX LIEN: In the event that there are Federal Tax Liens against the property, the United States would have the right to redeem the property within a period of 120 days from the date of such sale or the period allowable for redemption under local law, whichever is longer.

Pursuant to the Deed of Trust, the Trustee may postpone the sale by public announcement at the time and place designated or by posting a notice of the same, and act by agent in the execution of the sale. The parties secured by the Deed of Trust reserve the right to purchase the property at such sale. SENECA TRUSTEES, INC. 5000 Coombs Farm Drive, Suite 104 Morgantown, WV 26508 (304) 413-0044 (304) 292-2918 Toll free: (888) 534-3132 Reference File No. 78042

NOTICE OF **ADMINISTRATION TO CREDITORS, DISTRIBU-TEES & LEGATEES** 

(11,18oc)

Notice is hereby given that the following estates have been opened for probate in the Summers Fiduciary Supervi-

ESTATE OF: MARY LOU BOLLING

ADMINISTRATOR: TIMO-THY BOLLING

Subscribed and sworn to before me on September 26, 2023.

Donald R. Basham Jr. mers County (4,110c)

### WEST VIRGINIA **DEPARTMENT OF TRANSPORTATION Division of Highways** NOTICE TO **CONTRACTORS**

Bids will be received electronically by the West Virginia Department of Transportation Division of Highways through the Bid Express Bidding Service (www.bidx.com) and by sealed proposals (only when prequalification is waived) being received at its office in Building 5, Room 843, 1900 Kanawha Boulevard East, Charleston, West Virginia until December 12, 2023 at 10:00 AM (Eastern Standard Time). The bids will be downloaded and/or opened and read publicly thereafter for the constructions of the following project(s): Call: 013 Contract: 2022450009 State Project: S345-064-138.01 00 Federal Project: STBG-0064(428)D Description: CLEAN AND PAINT STRUC-TURE Mary Draper Ingles Bridge Mary Draper Ingles Bridge COUNTY: SUMMERS BRIDGE: 45A072, 45A073 SPAN(S): 6

#### TRANSPORTATION **Division of Highways** NOTICE TO **CONTRACTORS**

Bids will be received electronically by the West Virginia Department of Transportation Division of Highways through the Bid Express Bidding Service (www.bidx. com) and by sealed proposals (only when prequalification is waived) being received at its office in Building 5, Room 843, 1900 Kanawha Boulevard East, Charleston, West Virginia until December 12, 2023 at 10:00 AM (Eastern Standard Time). The bids will be downloaded and/or opened and read publicly thereafter for the constructions of the following project(s):

Call: 014 Contract: 2020000592 State Project: S345-64-138.30 00 Federal Project: NHPP-0064(421)D Description: STRUCTURE RENOVATION SANDSTONE BR 0.30 MI W WV20 - MP 138.29 **COUNTY: SUMMERS** BRIDGE: 2861.1 SPAN(S): 6 STRUCTURE STEEL: CON-CRETE SLAB ON FABRI-CATED STEEL GIRDER DBE GOAL: 8% OF CON-TRACT BID AMOUNT. BIDDER MUST PROVIDE WRITTEN ASSURANCE OF MEETING GOAL ON FORM IN PROPOSAL. **REMARKS:** 

Proposals will be received from prequalified and West Virginia licensed contractors only except that on Federal-Aid Projects a contractors' license is not required at time of bid, but will be required before work can begin. Registration is required with the

Apply at Hinton House Apts. 495 Stokes Drive. **Office Hours:** M - F(8 - 4)304-466-5299 囼 F



Backflow Installer & Tester • 12 Years Experience 10% Discount For Seniors • Free Estimates Now accepting all major credit cards.



8

Г

### City Of Hinton Accounts Payable Status By Vendor 2022-2023 Fiscal Year

City	Of Hinton Ac	counts Payable Status By	Vendor 202	2-2023 Fiscal Year	
Vendor	Amount Paid	Vendor	Amount Paid	Vendor	Amount Paid
84 Lumber A&A Safety, INC.	\$ 4,664.30 \$ 4,664.30	Frontier FSI Mid State Div Inc	\$ 4,223.04 \$ 1,842.00	Otter & Oak Pace Analytical Services, LLC	\$ 100.00 \$ 3,758.52
AAA Paving and Sealing	\$ 4,004.30	Ghent Fire Department	\$ 1,842.00	Pack, Lauren A	\$ 250.00
AAA Septic Tank & Portable Toilet Services	\$ 185.50	Gill, Billy Dan	\$ 360.00	Pack, Steve R	\$ 167.67
Adams Gotta Stop LLC Adams Power Equipment	\$ 230.00 \$ 3,231.67	Gill, Danny L Go Duck Media	\$ 375.00 \$ 14,000.52	PC Outdoors/Ryan Jesse Pearisburg Fire Department	\$ 50.70 \$ 75.00
Adkins Jr, Wilbert R	\$ 3,875.00	Gordon Food Service, Inc.	\$ 4,479.06	Pendleton Community Bank	\$ 15,523.06
Adkins, Brittany	\$ 50.00	Gore's Autobody	\$ 11.58	Petty Cash	\$ 450.00
Affordable Garage Doors LLC AFLAC	\$ 3,900.00 \$ 10,136.16	Graff, Christina Grainger	\$ 66.43 \$ 1,148.33	Pioneer Research Corporation Pipestem VFD	\$ 359.05 \$ 75.00
All Traffic Solutions	\$ 8,900.00	Graves, Madison	\$ 25.63	Pitney Bowes Lease	\$ 1,231.56
Allen, Nathan J Allen, Tina M	\$ 141.51 \$ 13,766.71	Gray, Anthony K Great West Retirement Services	\$ 375.00 \$ 7,425.00	Pitney Bowes Postage Powerline Industries Inc	\$ 5,407.06 \$ 647.57
American Brother Foundation	\$ 15,766.71 \$ 250.00	Greenbrier Environmental Group, Inc.	\$ 1,552.50	Prater, Tommy	\$ 1,000.00
American First Aid & Cylinder Testing	\$ 3,179.00	Greenbrier Ford	\$ 2,577.51	Priddy's Storage Center	\$ 14,269.12
American Water Capital Corp Andrews, Edward ,	\$ 4,972.60 \$ 75.00	Greenbrier Motor Company Greenbrier Nurseries	\$ 1,055.73 \$ 4,637.50	Professional Business Products PTS Solutions	\$ 425.10 \$ 3,618.00
Angell's Feed	\$ 3,088.79	Greenbrier Technologies & Electric	\$ 10,133.00	Public Safety Center	\$ 252.97
Anthony's Truck Repair	\$ 1,458.00	Griffith & Associates PLLC	\$ 19,802.00	Public Service Commission	\$ 1,675.68
Appalachian Aggregates Appalachian Heating	\$ 21,282.23 \$ 1,802.99	Grose, Jason R Grubb, Kristi	\$ 455.00 \$ 22.77	Raleigh County Solid Waste       Ramey Princeton	\$ 79.77 \$ 7,324.75
Appalachian Power	\$ 361.76	H.A.M. Sanitary Landfill, Inc.	\$ 11,367.30	Rancer, Gayle	\$ 50.00
ASCAP Park of Mount Hono	\$ 420.00 \$ 19,086.75	Harbert, Ronnie Harvey, Brooklynn D	\$ 300.00 \$ 14,395.00	Ratcliffe, Jeanette Reachh / F R C	\$ 100.00 \$ 10,500.00
Bank of Mount Hope Basham, Adrian	\$ 19,088.75	Harvey, Levi A	\$ 665.00	Reclaim Company LLC	\$ 10,500.00
Beaver VFD	\$ 25.00	Hatcher, Virginia L	\$ 42.66	Region I Plannning & Development Council	\$ 2,676.00
Beckley Newspaper Beckley Welding Supply, Inc.	\$ 1,562.07 \$ 171.57	Hatcher-Coulter, Virginia L Hayes, Charles	\$ 268.44 \$ 50.00	Retiree Health Benefit Trust Fund (PEIA) Revize LLC	\$ 11,550.00 \$ 2,086.00
Benjamin Farley Agency	\$ 315.00	HDL Companies	\$ 6,556.28	Richmond, Amy	\$ 5,860.38
Bennett Jr., Michael	\$ 72.77	Helms, Brandon C	\$ 250.00	Richmond, Andrea -	\$ 20.00
Bennett, Edie Bennett, Lorna S	\$ 50.00 \$ 900.00	Helms, Candice Hill Manufacturing Company	\$ 1,119.87 \$ 968.15	Richmond, Heidi N Richmond, Landon	\$ 469.01 \$ 260.00
Bennett, Mike	\$ 100.00	Hinton Area Foundation	\$ 3,100.00	Richmond, Robert W	\$ 280.00
BHM CPA Group, Inc.	\$ 5,000.00	Hinton CSO Phase one sewer	\$ 2,477.00	Riverside junk Removal	\$ 2,332.00 \$ 2,250.00
Big Four Drug Store Blackout Custom Tint, Inc.	\$ 25.00 \$ 1,200.00	Hinton Floral LLC Hinton Hardware	\$ 607.65 \$ 12,092.82	RLI Insurance Rocky Top Chrysler Jeep Dodge	\$ 2,250.00 \$ 42,046.50
BMI	\$ 421.00	Hinton Outfitters	\$ 100.00	Romanello, Courtney	\$ 307.19
Bobcat of Advantage Valley Bowden, Anthony J	\$ 2,214.13 \$ 375.00	Hinton Railroad days Hinton Sanitary Board	\$ 9,347.00 \$ 12,215.74	Safe and Sound Security Systems Inc.           Schindler Elevator Corporation	\$ 13,345.00 \$ 10,483.10
Bowling, Jim	\$ 77.80	Hinton Stormwater Mitigation project	\$ 87,746.63	Scott, Jackson L	\$ 3,092.57
Bowyer's Tree Trimming	\$ 2,200.00	Hinton West Virginia Daily News	\$ 3,106.71	Sears Septic, & Excavating	\$ 16,250.00
BOYD CAT Rental Store Bragg, Adam W	\$ 1,569.22 \$ 375.00	Hite, Linda Hobo's Towing, LLC	\$ 50.06 \$ 450.00	SESAC INC Shade Equipment Co.	\$ 553.00 \$ 100.80
Bragg, Morgan G.	\$ 175.00	Home City Ice	\$ 461.30	Sheriff of Summers County	\$ 15,000.00
Braybon, Kevin	\$ 100.00	Hoyle, Michael S	\$ 635.00	Sherwin-Williams Co.	\$ 220.11
Breathing Air Systems Brent Jones Contracting	\$ 1,351.77 \$ 100.00	Ideal Distributing, Inc. Innovative Wireless Technologies, Inc.	\$ 2,465.31 \$ 42.00	Smith, Reginald A SNL Aeration	\$ 50.00 \$ 3,343.00
Bridge Street Ashland	\$ 790.72	Ipma HR	\$ 286.50	SOUTHEASTERN CHEMICAL CO.	\$ 182.45
Bridgeport Equipment & Tools	\$ 277.94	J & M Heating & Air	\$ 32,209.46	Southern Roots Beauty Shop	\$ 50.41
Bridges, Kerry L Bridgestreet Auto Repair Center	\$ 1,100.00 \$ 1,154.20	Jabo Jarrell's Exxon	\$ 3,368.24 \$ 391.14	Southern Sanitation Southern West Virginia Asphalt	\$ 29,699.80 \$ 203.00
Brooks, Juanita	\$ 32.00	Johnson's Fire Equipment Company	\$ 3,509.78	Southern WV CVB	\$ 3,273.30
Brown, Miricle Brust, Christopher C	\$ 50.00 \$ 869.65	Jumping Branch/Nimitz VFD Kenny's Garage, LLC	\$ 150.00 \$ 11,180.62	Staples Starks, Dale R	\$ 8,999.43 \$ 375.00
Buckshot's	\$ 2,200.00	Kesner, Donna	\$ 11,180.02	States, Date K           State Electric Supply Company	\$ 6,475.17
C. Adam Toney Discount Tires	\$ 583.76	Kesner, Sandra	\$ 8.24	State Equipment, Inc.	\$ 191.28
C2G Engineering Inc Cardinal Printing	\$ 17,394.56 \$ 1,074.00	King's Tire Service, INC. Kroger #743	\$ 772.00 \$ 4,306.86	SteelCON Supply Co. Stephens, Geoffrey R	\$ 7,366.28 \$ 375.00
Catholic Charities WV	\$ 50.00	Laury, Julie	\$ 50.00	Suddenlink Communications	\$ 1,874.29
CCBCC Operations, LLC	\$ 2,969.66	Leedy Elevator Inspection	\$ 690.00	Summers Concrete Supply	\$ 18,980.00
Cedar Grove Fire Department Cedar Lakes Conference Center	\$ 100.00 \$ 94.00	Lemon, Howard T Leslie Jr, James	\$ 105.00 \$ 138.25	Summers County Commission Summers County Council on Aging	\$ 15,000.00 \$ 6,500.00
Central Supply Co.	\$ 20,698.22	LIFEFITNESS	\$ 10,284.18	Summers County EMS	\$ 125.00
CFS Inspections Chambers Land Surveying	\$ 1,160.00 \$ 3,150.00	Lightner, Betty Linde Gas & Equipment Inc.	\$ 50.00 \$ 315.00	Summers County Health Department           Summers County High School Football	\$ 7,303.19 \$ 600.00
Charleston Acoustics Supply	\$ 17,594.73	Lipscomb, Jonathan	\$ 100.00	Summers County High School Football	\$ 1,000.00
Charter Machine Company	\$ 510.00	Lowe's	\$ 40,783.75	Summers County Public Library	\$ 7,800.00
Chewning, Derick W Cintas	\$ 375.00 \$ 12,512.97	Lowell Repair Service Lucky Rivers Cafe and Catering	\$ 299.37 \$ 2,155.78	Summers County Schools           Summers County Sheriff Att: Treasurer Office	\$ 35,422.00 \$ 110.74
CITCO Water	\$ 2,083.68	Main Street Builders, LLC	\$ 69,540.00	Summit Community Bank	\$ 105,790.56
City National Bank	\$ 116,480.88	Maltsberger, Tyler	\$ 84.80	Sunshine Graphics, LLC	\$ 502.45
City of Hinton City of Hinton CSO Abatement Project Phase I	\$ 47,300.00 \$ 16,441.58	Mann, Amber Mann, Brian	\$ 100.00 \$ 25.00	Taylor, Mary Jane Technical Sweeping Services	\$ 50.00 \$ 298.25
City of Hinton(5) RR Museum	\$ 31.82	Marc Office Furniture Inc	\$ 570.00	Temple, Margie	\$ 100.00
Coal City VFD Collins, John D	\$ 25.00 \$ 600.00	Martin, Bryce Allen Martin, Paula -	\$ 375.00 \$ 50.01	The Graham House The Guest House on Courthouse Square	\$ 576.64 \$ 269.00
Costomiris Enterprises	\$ 1,825.00	Mattin, Faula - Matheny Fire & Emergency	\$ 4,101.40	The Market on Courthouse Square LLC	\$ 1,055.00
Cox, Bobby Wayne	\$ 550.00	Matheny Motor Truck Co.	\$ 11,762.94	TK Elevator Corporation	\$ 1,946.68
Craword, Lori Crewey, Nick	\$ 100.00 \$ 585.00	McCoys Country Farm MCM Electric, LLC	\$ 700.00 \$ 22,243.40	ToeTally Polished Nails & Detra's Boutique Triangle One Stop	\$ 75.00 \$ 17,401.32
Cyrus, Leah	\$ 30.00	Meador, Larry	\$ 22,243.40 \$ 399.51	Trophy Showcase	\$ 17,401.32 \$ 428.50
DataMax Holdings, LLC	\$ 699.92	Meador, Larry K	\$ 628.65	Tucker, Christopher	\$ 34.51
Dawn Sportsman Club inc Dent, David	\$ 100.00 \$ 50.00	Meadow Bridge VFD Meadows, Cris C	\$ 125.00 \$ 2,042.19	U S POSTAL SERVICE United Rentals	\$ 6,644.03 \$ 27,747.62
,	\$ 50.00	Meadows, Cris C Meadows, Daniel V	\$ 460.84	United Security Agency	\$ 27,747.62
Dept. of Environmental Protection	\$ 725.00			II i lou T	\$ 215,009.16
Dixon Masonry	\$ 6,450.00	Miller's Bug Buster Exterminating	\$ 1,807.20	United States Treasury	
			\$ 1,807.20 \$ 373.35 \$ 1,956.72	US Bank US Foods, Inc.	\$ 56,001.75 \$ 2,402.80
Dixon Masonry Domain Listings Eaglebarger, James Eaglebarger, Michele	\$ 6,450.00 \$ 576.00 \$ 2,080.00 \$ 52.00	Miller's Bug Buster Exterminating         Miss Utility of WV         Mobile Communications America         Monongahela Power Company	\$ 373.35 \$ 1,956.72 \$ 222,317.26	US Bank US Foods, Inc. USA Bluebook	\$ 56,001.75 \$ 2,402.80 \$ 1,088.43
Dixon Masonry Domain Listings Eaglebarger, James Eaglebarger, Michele Empire Salvage & Recycling, Inc.	\$ 6,450.00 \$ 576.00 \$ 2,080.00 \$ 52.00 \$ 23,200.00	Miller's Bug Buster Exterminating         Miss Utility of WV         Mobile Communications America         Monongahela Power Company         Mountain State ESC	\$ 373.35 \$ 1,956.72 \$ 222,317.26 \$ 45.00	US Bank US Foods, Inc. USA Bluebook USDA Rural Development	\$ 56,001.75 \$ 2,402.80 \$ 1,088.43 \$ 75,516.00
Dixon Masonry Domain Listings Eaglebarger, James Eaglebarger, Michele	\$ 6,450.00 \$ 576.00 \$ 2,080.00 \$ 52.00	Miller's Bug Buster Exterminating         Miss Utility of WV         Mobile Communications America         Monongahela Power Company	\$ 373.35 \$ 1,956.72 \$ 222,317.26	US Bank US Foods, Inc. USA Bluebook	\$ 56,001.75 \$ 2,402.80 \$ 1,088.43
Dixon Masonry Domain Listings Eaglebarger, James Eaglebarger, Michele Empire Salvage & Recycling, Inc. Encova Insurance Envirosigns ESRI	\$ 6,450.00 \$ 576.00 \$ 2,080.00 \$ 52.00 \$ 23,200.00 \$ 1,878.00	Miller's Bug Buster Exterminating         Miss Utility of WV         Mobile Communications America         Monongahela Power Company         Mountain State ESC         Mountaineer Computer Systems Inc	\$ 373.35 \$ 1,956.72 \$ 222,317.26 \$ 45.00 \$ 3,626.96	US Bank US Foods, Inc. USA Bluebook USDA Rural Development Uveon Technologies, LLC	\$ 56,001.75 \$ 2,402.80 \$ 1,088.43 \$ 75,516.00 \$ 4,378.00 \$ 56,600.00 \$ 1,086.90
Dixon Masonry Domain Listings Eaglebarger, James Eaglebarger, Michele Empire Salvage & Recycling, Inc. Encova Insurance Envirosigns ESRI EZ Facility	\$ 6,450.00 \$ 576.00 \$ 2,080.00 \$ 52.00 \$ 23,200.00 \$ 1,878.00 \$ 1,134.24 \$ 1,150.00 \$ 1,561.45	Miller's Bug Buster ExterminatingMiss Utility of WVMobile Communications AmericaMonongahela Power CompanyMountain State ESCMountaineer Computer Systems IncMountaineer Gas CompanyMountin Plex Media II LLCMounts, Stephen D	\$ 373.35 \$ 1,956.72 \$ 222,317.26 \$ 45.00 \$ 3,626.96 \$ 15,184.34 \$ 500.00 \$ 388.50	US Bank US Foods, Inc. USA Bluebook USDA Rural Development Uveon Technologies, LLC VanNostrand Architects Vest's Sales and Service, Inc. Veterans Memorial Museum	\$ 56,001.75 \$ 2,402.80 \$ 1,088.43 \$ 75,516.00 \$ 4,378.00 \$ 56,600.00 \$ 1,086.90 \$ 3,000.00
Dixon Masonry Domain Listings Eaglebarger, James Eaglebarger, Michele Empire Salvage & Recycling, Inc. Encova Insurance Envirosigns ESRI EZ Facility Farmer, Gary W	\$ 6,450.00 \$ 576.00 \$ 2,080.00 \$ 52.00 \$ 23,200.00 \$ 1,878.00 \$ 1,134.24 \$ 1,150.00 \$ 1,561.45 \$ 406.91	Miller's Bug Buster ExterminatingMiss Utility of WVMobile Communications AmericaMonongahela Power CompanyMountain State ESCMountaineer Computer Systems IncMountaineer Gas CompanyMountin Plex Media II LLCMounts, Stephen DMPX Media II	\$ 373.35 \$ 1,956.72 \$ 222,317.26 \$ 45.00 \$ 3,626.96 \$ 15,184.34 \$ 500.00	US Bank US Foods, Inc. USA Bluebook USDA Rural Development Uveon Technologies, LLC VanNostrand Architects Vest's Sales and Service, Inc.	\$ 56,001.75 \$ 2,402.80 \$ 1,088.43 \$ 75,516.00 \$ 4,378.00 \$ 56,600.00 \$ 1,086.90
Dixon Masonry Domain Listings Eaglebarger, James Eaglebarger, Michele Empire Salvage & Recycling, Inc. Encova Insurance Envirosigns ESRI EZ Facility	\$ 6,450.00 \$ 576.00 \$ 2,080.00 \$ 52.00 \$ 23,200.00 \$ 1,878.00 \$ 1,134.24 \$ 1,150.00 \$ 1,561.45	Miller's Bug Buster ExterminatingMiss Utility of WVMobile Communications AmericaMonongahela Power CompanyMountain State ESCMountaineer Computer Systems IncMountaineer Gas CompanyMountin Plex Media II LLCMounts, Stephen D	\$ 373.35 \$ 1,956.72 \$ 222,317.26 \$ 45.00 \$ 3,626.96 \$ 15,184.34 \$ 500.00 \$ 388.50 \$ 1,500.00	US BankUS Foods, Inc.USA BluebookUSDA Rural DevelopmentUveon Technologies, LLCVanNostrand ArchitectsVest's Sales and Service, Inc.Veterans Memorial MuseumVFP Fire SystemsWalk for Her LifetimeWalls, Ashley N	\$ 56,001.75 \$ 2,402.80 \$ 1,088.43 \$ 75,516.00 \$ 4,378.00 \$ 56,600.00 \$ 1,086.90 \$ 3,000.00 \$ 1,020.00
Dixon Masonry Domain Listings Eaglebarger, James Eaglebarger, Michele Empire Salvage & Recycling, Inc. Encova Insurance Envirosigns ESRI EZ Facility Farmer, Gary W Fastenal Industrial & Construction Supplies FBMC (Mountaineer Flex) Ferguson Enterprises	\$ 6,450.00 \$ 576.00 \$ 2,080.00 \$ 23,200.00 \$ 1,878.00 \$ 1,134.24 \$ 1,150.00 \$ 1,561.45 \$ 406.91 \$ 1,233.61 \$ 12,180.59 \$ 2,187.36	Miller's Bug Buster ExterminatingMiss Utility of WVMobile Communications AmericaMonongahela Power CompanyMountain State ESCMountaineer Computer Systems IncMountaineer Gas CompanyMountin Plex Media II LLCMounts, Stephen DMPX Media IIMunicipal Finance Officer's Association of WVNahodil, BrittanyNational Pools of Roanoke Inc.	\$ 373.35 \$ 1,956.72 \$ 222,317.26 \$ 45.00 \$ 3,626.96 \$ 15,184.34 \$ 500.00 \$ 388.50 \$ 1,500.00 \$ 250.00 \$ 50.00 \$ 50.00 \$ 13,010.00	US BankUS Foods, Inc.USA BluebookUSDA Rural DevelopmentUveon Technologies, LLCVanNostrand ArchitectsVest's Sales and Service, Inc.Veterans Memorial MuseumVFP Fire SystemsWalk for Her LifetimeWalls, Ashley NWaterway	\$ 56,001.75 \$ 2,402.80 \$ 1,088.43 \$ 75,516.00 \$ 4,378.00 \$ 56,600.00 \$ 1,086.90 \$ 3,000.00 \$ 1,020.00 \$ 1,020.00 \$ 500.00 \$ 40.63 \$ 7,406.45
Dixon Masonry Domain Listings Eaglebarger, James Eaglebarger, Michele Empire Salvage & Recycling, Inc. Encova Insurance Envirosigns ESRI EZ Facility Farmer, Gary W Fastenal Industrial & Construction Supplies FBMC (Mountaineer Flex)	\$ 6,450.00 \$ 576.00 \$ 2,080.00 \$ 23,200.00 \$ 1,878.00 \$ 1,134.24 \$ 1,150.00 \$ 1,561.45 \$ 406.91 \$ 1,233.61 \$ 1,233.61 \$ 12,180.59	Miller's Bug Buster ExterminatingMiss Utility of WVMobile Communications AmericaMonongahela Power CompanyMountain State ESCMountaineer Computer Systems IncMountaineer Gas CompanyMountin Plex Media II LLCMounts, Stephen DMPX Media IIMunicipal Finance Officer's Association of WVNahodil, Brittany	\$ 373.35 \$ 1,956.72 \$ 222,317.26 \$ 45.00 \$ 3,626.96 \$ 15,184.34 \$ 500.00 \$ 388.50 \$ 1,500.00 \$ 250.00 \$ 50.00	US BankUS Foods, Inc.USA BluebookUSDA Rural DevelopmentUveon Technologies, LLCVanNostrand ArchitectsVest's Sales and Service, Inc.Veterans Memorial MuseumVFP Fire SystemsWalk for Her LifetimeWalls, Ashley N	\$ 56,001.75 \$ 2,402.80 \$ 1,088.43 \$ 75,516.00 \$ 4,378.00 \$ 56,600.00 \$ 1,086.90 \$ 3,000.00 \$ 1,020.00 \$ 500.00 \$ 40.63
Dixon Masonry Domain Listings Eaglebarger, James Eaglebarger, Michele Empire Salvage & Recycling, Inc. Encova Insurance Envirosigns ESRI EZ Facility Farmer, Gary W Fastenal Industrial & Construction Supplies FBMC (Mountaineer Flex) Ferguson Enterprises Fifth Third Bank First Media Services LLC Fisher Auto Parts	\$ 6,450.00 \$ 576.00 \$ 2,080.00 \$ 23,200.00 \$ 1,878.00 \$ 1,134.24 \$ 1,150.00 \$ 1,561.45 \$ 406.91 \$ 1,233.61 \$ 12,180.59 \$ 2,187.36 \$ 38,731.68 \$ 1,000.00 \$ 6,021.88	Miller's Bug Buster ExterminatingMiss Utility of WVMobile Communications AmericaMonongahela Power CompanyMountain State ESCMountaineer Computer Systems IncMountaineer Gas CompanyMountin Plex Media II LLCMounts, Stephen DMPX Media IIMunicipal Finance Officer's Association of WVNahodil, BrittanyNational Pools of Roanoke Inc.New River Gateway CVBNicholas Printing Inc.	\$ 373.35 \$ 1,956.72 \$ 222,317.26 \$ 45.00 \$ 3,626.96 \$ 15,184.34 \$ 500.00 \$ 388.50 \$ 1,500.00 \$ 250.00 \$ 250.00 \$ 50.00 \$ 13,010.00 \$ 228.59 \$ 7,639.57 \$ 713.00	US BankUS Foods, Inc.USA BluebookUSDA Rural DevelopmentUveon Technologies, LLCVanNostrand ArchitectsVest's Sales and Service, Inc.Veterans Memorial MuseumVFP Fire SystemsWalk for Her LifetimeWalls, Ashley NWaterwayWeikle, Leslie RWest Union BankWest Virginia American Water Company	\$ 56,001.75 \$ 2,402.80 \$ 1,088.43 \$ 75,516.00 \$ 4,378.00 \$ 56,600.00 \$ 1,086.90 \$ 3,000.00 \$ 1,020.00 \$ 1,020.00 \$ 40.63 \$ 7,406.45 \$ 50.00 \$ 59,603.96 \$ 23,754.99
Dixon Masonry Domain Listings Eaglebarger, James Eaglebarger, Michele Empire Salvage & Recycling, Inc. Encova Insurance Envirosigns ESRI EZ Facility Farmer, Gary W Fastenal Industrial & Construction Supplies FBMC (Mountaineer Flex) Ferguson Enterprises Fifth Third Bank First Media Services LLC	\$ 6,450.00 \$ 576.00 \$ 2,080.00 \$ 23,200.00 \$ 1,878.00 \$ 1,134.24 \$ 1,150.00 \$ 1,561.45 \$ 406.91 \$ 1,233.61 \$ 1,233.61 \$ 1,2180.59 \$ 2,187.36 \$ 38,731.68 \$ 1,000.00	Miller's Bug Buster ExterminatingMiss Utility of WVMobile Communications AmericaMonongahela Power CompanyMountain State ESCMountaineer Computer Systems IncMountaineer Gas CompanyMountin Plex Media II LLCMounts, Stephen DMPX Media IIMunicipal Finance Officer's Association of WVNahodil, BrittanyNational Pools of Roanoke Inc.Nell Jean Enterprise, Inc.New River Gateway CVB	\$ 373.35 \$ 1,956.72 \$ 222,317.26 \$ 45.00 \$ 3,626.96 \$ 15,184.34 \$ 500.00 \$ 388.50 \$ 1,500.00 \$ 250.00 \$ 250.00 \$ 50.00 \$ 228.59 \$ 7,639.57	US BankUS Foods, Inc.USA BluebookUSDA Rural DevelopmentUveon Technologies, LLCVanNostrand ArchitectsVest's Sales and Service, Inc.Veterans Memorial MuseumVFP Fire SystemsWalk for Her LifetimeWalls, Ashley NWaterwayWeikle, Leslie RWest Union Bank	\$ 56,001.75 \$ 2,402.80 \$ 1,088.43 \$ 75,516.00 \$ 4,378.00 \$ 56,600.00 \$ 1,086.90 \$ 3,000.00 \$ 1,020.00 \$ 1,020.00 \$ 500.00 \$ 40.63 \$ 7,406.45 \$ 50.00 \$ 59,603.96

## **Fall Events at the Seneca Rocks Discovery Center**

eca Rocks Discovery Cen- Loop. ter, in cooperation with the • Ranger Talks -Eastern National Forests 11:30 a.m. and 2:30 Interpretive Association, is pleased to announce the history and scifall programming schedule. The center is open Thursday through Monday from 9:30 a.m. to 5 p.m. and closed Tuesday and Wednesday. All programs meet at the Discovery Center until otherwise noted.

Daily Programs: • Junior Ranger Station – Stop in between 10 a.m. and 4 p.m. for a variety of programs for children.

• The Sites Homestead – Open daily for tours from 10 a.m. to 4 p.m.

Saturdays and Sundays: Beginner Birding Hike – 10 a.m., discover the basics of birding as you go for a morning stroll. Binoculars provided. • Discover the Forest Guided Hikes – 11 a.m. and 2 p.m. Get better acquainted with the national forest while hiking

SENECA ROCKS W.Va. along the <sup>3</sup>/<sub>4</sub>-mile (Hinton News)- The Sen- Watershed Discovery

> p.m. Dig deeper into ence behind the scenery at the Discovery Center.

Select Weekends: • Artisan Exhibits – Visitors may purchase handmade originals and watch visiting artisans demonstrate their craft. For a complete schedule of artisans, or to become a visiting artisan yourself, contact alison.bailey@usda.gov.

**Special Events:** • Sept. 30, Military History Weekend. Learn about the military history of the area from the **Revolutionary War** and WWII to today. A display of original uniforms will be featured at the Sites Homestead from 10 a.m. to 4 p.m. Reading. Listen to selections from David

Umling's fiction and non-fiction works at the Sites Homestead from 1 p.m. to 3 p.m. • Oct. 21, Rock-tober. Enjoy rock games, rock crafts and rock talks at our celebration of all things geology. Enjoy a special evening program with Dr. Joseph Lebold, one of the authors of "Roadside Geology of West Virginia," at 7:30 p.m. • Oct. 28, Bat Carnival & Farewell Party. Try your luck at the bat-themed games in honor of International Bat Week. At the Sites Homestead. visit with costumed interpreter, Cathy Milton, as she brings the story of Dorothy Sites to a close with her "Farewell Party."

Seneca Rocks Discovery Center and Sites Homestead will close for the season on Sunday, Oct. 29, at the end of the day. All programs are subject to cancellation or change. • Oct. 7, Local Author For more information call 304-567-2827 or email alison.bailey@usda.gov.

Last week we ended up looking at why David's throne and God's throne are one and the same. We will finish that topic this week.

### Christ On David's Throne (Part 4) by David Padfield

What Will David's Throne Do For Him? (continued)

We also read of how "Solomon sat on the throne of the Lord as king instead of David his father, and prospered; and all Israel obeyed him" (1 Chron. 29:23). Solomon himself said, "Now therefore, as the Lord lives, who has established me and set me on the throne of David my father, and who has made me a house, as He promised, Adonijah shall be put to death today!" (1 Kings 2:24). Solomon also said, "So the Lord has fulfilled His word which He spoke; and I have filled the position of my father David, and sit on the throne of Israel, as the Lord promised; and I have built a house for the name of the Lord God of Israel." (1 Kings 8:20).

When we put these passages together, we see how Solomon sat on "the throne of David," "the throne of the Lord," "the throne of Israel, " and "the throne of the kingdom of the Lord over Israel" all at the same time.

#### **Christ On His Throne**

The prophet Zechariah prophesied about the reign of Christ, and said, "He shall build the temple of the Lord. He shall bear the glory, and shall sit and rule on His throne; so He shall be a priest on His throne, and the counsel of peace shall be between them both." (Zech. 6:13).

Christ was to do three things on His throne: 1) He would sit on His throne, 2) He would be a priest on His throne, and 3) He would rule on His throne. If we put this into the form of a syllogism, we would say: 1) He would rule on His throne while priest, 2) according to Hebrews 8:1, He is a priest on His throne now, and 3) therefore, He is ruling on His throne now.

Notice another syllogism: 1) He is a priest on His throne (Zech. 6:13), 2) He is a priest in heaven (Heb. 4:14), and 3) therefore, His throne is in heaven!

One last syllogism for your consideration: 1) He could not be a priest if He were on earth (Heb. 8:4), 2) however, He is a priest on His throne (Zech. 6:13), 3) therefore, His throne cannot be on earth!

#### **Christ And Coniah**

Jeremiah had condemned king Coniah as a "despised, broken idol" (Jer. 22:24-30). Coniah (also called Jeconiah) was to be cast out of the land and brought into captivity. We are further informed that he was a "man who shall not prosper in his days; for none of his descendants shall prosper, sitting on the throne of David, and ruling anymore in Judah" (Jer. 22:30). Notice this carefully: Coniah would never have a descendent of his sitting on the throne of David and ruling in Judah.

We need to notice the genealogy of this man. Jehoiakim begot Coniah (1 Chron. 3:16; Jer. 22:24). Coniah (Jeconiah) begot Shealtiel (1 Chron. 3:17; Matt. 1:12). Christ is a descendant of Shealtiel (Matt. 1:12).

Therefore, since Christ is a descendant of Coniah, He cannot sit on the throne of David and rule in Judah! Yet, this is the very heart of modern premillennialism! The truth is that Christ is on the throne of David—but not in the land of Judah. He is on the throne of David in heaven where He must reign "till He has put all enemies under His feet" (1 Cor. 15:25). Conclusion

When Our Lord returns it will not be for the purpose of establishing a kingdom-He is at this very

moment the King of kings and Lord of Lords (Rev. 17:14). He rules as sovereign King in His kingdom right now. When He returns He will deliver "the kingdom to God the Father, when He puts an end to all rule and all authority and power" (1 Cor. 15:24).

> Copyright © 2022 David Padfield Send comments to: zionchurch@padfield.com Paid for by Shockley Hill church of Christ.

We meet at 3293 Tug Creek Mountain Road Sunday Morning Worship 9:30 Bible Study 10:30 Worship 11:15 Wednesday Bible Study 6:30 We would love to have you come and study with us. 304-466-5907, 304-445-5115, 304-860-7179

### City Of Hinton Accounts Payable Status By Vendor 2022-2023 Fiscal Year

Continued From Previous Page)		
Vendor	Amount Paid	Vendor
West Virginia Division of Labor	\$ 370.00	Witmer Public Safe
West Virginia Labor Law Poster Serv.	\$ 99.50	WJLS-FM
West Virginia Municipal League	\$ 2,113.20	Wolf Creek Inspect
West Virginia Pipeline, Inc.	\$ 12,500.00	Womacks, Gage -
West Virginia State Firemen's Association	\$ 200.00	Workforce West Vi
West Virginia State Treasurer's Office	\$ 3,778.00	WTNJ-FM
West Virginia Tractor Company	\$ 2,432.09	WV Department of

Vendor	Amount Paid
Witmer Public Safety Group, Inc.	\$ 12,797.41
WJLS-FM	\$ 1,155.00
Wolf Creek Inspections, LLC	\$ 250.00
Womacks, Gage -	\$ 65.00
Workforce West Virginia	\$ 2,302.11
WTNJ-FM	\$ 600.00
WV Department of Tax & Revenue	\$ 43 163 48

Vendor	Amount Paid
WVcorp	\$ 160,672.25
WVDEP REAP PPOD Program	\$ 299.00
WVNS	\$ 5,045.75
Xerox Financial Services	\$ 4,471.31
Zaf Appraisals	\$ 2,900.00
Ziegler & Ziegler LC	\$ 230,859.41
Mountaineer Elex /FBMC	\$ 3 843 46

webt virginia riaetor company	φ =, .5 =.05	in a Department of Tail to Hereinat	\$ 15,105.10		\$ 5,6 15.10
Whitman Exterminating Company	\$ 1,000.00	WV Public Employees Insurance	\$ 171,265.92	Report Total	\$ 3,466,673.08
Wilcox, Pat	\$ 50.00	WV Public Employees Retirement	\$ 101,000.52	Report Total	\$ 3,466,673.08
Wills, Tyler	\$ 3,250.00	WV State Auditors Office	\$ 400.00		

### City of Hinton Revenue and Expense 2022-2023 - Department Summary - June 30, 2023

Fund General Fund Revenues	YTD Actual	Annua Budge
Property Tax	298,124.61	350,972.00
Excess Levy	160,181.12	187,773.00
Oil & Gas Tax	13,055.52	23,000.00
Utility Tax	249,768.23	235,000.00
Utility Tax - Hinton Utilities	14,801.51	25,000.00
Business & Occupation Tax	1,722,070.53	1,700,000.00
Wine and Liquor Tax	39,494.02	42,000.00
Animal Control Tax	86.40	100.00
Hotel Occupancy Tax	20,038.40	19,000.00
Amusement Tax	760.47	1,200.00
Licenses	5,044.25	7,000.00
Building Permit Fees	58,911.35	61,000.00
Miscellaneous Permits	38.00	100.00
Franchise Fees	31,795.94	42,000.00
IRP Truck Fees	44,112.05	40,000.00
Parks & Recreation/Pool	94,870.07	95,000.00
Parks & Recreation/ Fitness Center	71,575.12	58,000.00
Rents and Concessions	6,301.00	15,000.00
Fines, Fees and Court Costs	11,391.00	15,000.00
Interest Earned	56,771.26	48,000.00
Gaming Income	10,310.40	11,000.00
Sale of Fixed Assets	0.00	5,000.00
Accident reports	0.00	500.00
Video Lottery	2,509.84	2,500.00
Miscellaneous Revenues	191,802.91	196,177.00
Total Revenues	3,103,814.00	3,180,322.00
Expenditures		
Mayor	14,985.82	15,748.00
Council	27,633.63	32,906.00
City Manager	71,884.73	79,595.00
Finance	68,734.07	65,170.00
City Clerk	400.00	0.00
Police Judge	11,059.62	11,480.00
City Attorney	23,633.32	22,400.00
Regional Development Authorirty	2,676.00	2,676.00
City Hall	314,591.25	293,700.00
Other Buildings	382,485.62	445,096.00
Police Department	594,852.50	606,704.00
	448,592.45	385,950.00
Fire Department	110,000	
Fire Department Dog Warden	7,592.60	8,564.00

(continued from previous column)		
Street Lights	67,750.09	71,175.00
Health Department	6,500.00	6,563.00
Parks	163,926.96	168,835.00
Visitors Bureau	9,840.23	11,000.00
Fairs and Festivals	20,353.73	21,450.00
Swimming Pool - Water Slide	138,150.95	108,668.00
Fitness/Community Center	53,564.39	53,195.00
Youth Programs	2,115.00	10,315.00
Library	7,800.00	7,200.00
Beautification	7,367.92	10,175.00
Aging Program	6,500.00	6,563.00
Total Expenditures	2,986,718.72	3,180,322.00
Excess Revenues Over (Under) Expenditures	117,095.28	0.00
Fund balance at beginning of year	150,738.44	
Fund balance at end of year	107,936.53	
Fund Fire Fund		YTD Actual
Revenues		
Revenues Contributions other Entities		47,332.00
		47,332.00 8.24
Contributions other Entities		
Contributions other Entities Interest Earned		8.24
Contributions other Entities Interest Earned Total Revenues		8.24
Contributions other Entities Interest Earned Total Revenues Expenditures		8.24 47340.24
Contributions other Entities Interest Earned Total Revenues Expenditures Fire Department		8.24 47340.24 59,603.96
Contributions other Entities Interest Earned Total Revenues Expenditures Fire Department Social services		8.24 47340.24 59,603.96 0.00
Contributions other Entities Interest Earned Total Revenues <b>Expenditures</b> Fire Department Social services Total Expenditures Excess Revenues Over (Under)		8.24 47340.24 59,603.96 0.00 59,603.96

Fund Development Authority	YTD Actual
Revenues	
Rent	51,649.30
Total Revenues	51,649.30
Expenditures	
Other Buildings	102,132.14
Total Expenditures	102,132.14
Excess Revenues Over (Under) Expenditures	(50,482.84)
Fund balance at beginning of year	11,031.05
Fund balance at end of year	32,724.50

,			
Fund Building Commission		YTD Actual	
Revenues			
Rent		72,396.48	
Interest Earned		8.02	
Misc Revenues		30.00	
Total Revenues		72434.5	
Expenditures			
City Hall		8,960.90	
Other Buildings		77,148.74	
Total Expenditures		86,109.64	
Excess Revenues Over (Under) Expenditures		(13,675.14)	
Fund balance at beginning of year		49,473.53	
Fund balance at end of year		23,396.75	
Fund Sewer Fund	YTD Actual	Annual Budget	
Revenues			
Unmetered Commercial Sales	1,208.36	1,049.00	
Metered Residential Sales	529,055.29	657,350.00	
Metered Commercial Sales	165,413.27	175,865.00	
Metered Public Authoirity Sales	108,669.60	118,427.00	
Penalties	20,187.48	19,945.00	
Interest Earned	8,881.68	170.00	
Miscellaneous Revenues	42,392.81	3,191.00	
Tap Fees	5,350.00	350.00	
Total Revenues	881,158.49	976,647.00	
Expenditures			
Sanitary Sewer	833,841.92	976,647.00	
Total Expenditures	833,841.92	976,647.00	
Excess Revenues Over (Under) Expenditures	47,316.57	0.00	

Fund Coal Severance Tax	YTD Actual	Annual Budget
Revenues		
Coal Severance Tax	7,891.25	4,000.00
Total Revenues	7,891.25	4,000.00
Expenditures		
City Hall	0.00	4,500.00
Total Expenditures	0.00	4,500.00
Excess Revenues Over (Under) Expenditures	7,891.25	
Fund balance at beginning of year	12,102.44	
Fund balance at end of year	22,956.50	

Wednesday, October 11, 2023

### LOCAL NEWS 10

# **Memories of the Past: Mom's October Song**



Photo provided by Lisa Abshire

### Lisa Abshire

have a month, but we was my turn.

**MAIN STAGE** 

Friday

3:30-5 p.m. - O.Y.B.

5:30-7 p.m. - RedLine

7:30-9 p.m. - Hair Sup-

Saturday

Lee McQuade

men

Band

ply

11:30 a.m.-1 p.m. - Corey Boxer

didn't know that then. My Mom's October I remember trying not the car, and my daugh-Song began one day in to fall apart when my ter and Aunt Ruth knew September when we world was silently im- something was wrong on her knee and said, eyes of the woman who out. We waited until we you have three months had been my strength left. Six if you're fortu- every time my world My strong and stoic nate. My mother didn't had fallen apart. Now, it Dad falling in tears was

We made it back to got home to tell Dad. more than I could han-

all my family.

One beautiful day, my Mom asked to go to Sandstone Falls on a picnic. The good Lord must have known because the day before, I had bought a bunch of premade sandwiches and salads. We piled into the car, and off we went. My Mom smiled so big, and we all had the best time. Little did we know it was to be the last family outing we would have. Mom began rapidly going downhill and spent more time in the hospital and asleep than able to enjoy anything.

One good day, Mom had asked to watch one last movie with me: "The Christmas Shoes." То this day, I can't similar. In my mind's life. eye, I can still see si-

about how beautiful the Song was complete.

watched the movie.

dle. My Mom's tears watch that movie with- foliage was. The Twin alone were enough to out breaking down. I Lakes looked like a break even my stony believe with my whole scene from a Canadian heart. I was torn apart heart that she was try- postcard. It seemed at by grief, but I was deter- ing to prepare me for odds with the fact I was mined to stay strong for her passing with that losing one of the most movie, as its theme was important people in my

> Mom passed away lent tears falling from on October 11. At the my Mom's eyes as we hospital, they brought out a hospitality cart. On Oct. 9, my Mom It always struck me as suffered a major stroke strange that you only that left her on a venti- get the royal treatment lator. After testing de- when a loved one passtermined she was brain es away. The trip home dead, the decision was felt surreal. In a way, made to let her go. I re- life has ever since. Mom member, on the trip to was laid to rest on Oct. the hospital, thinking 14, 2014. Her October



A mother and daughter venture for therapeutic massage & energy healing for people and animals.

By Appointment. Accepting Clients.

Massage Therapy Contact: Michelle Adair - 505-240-7025

Energy Healing Session Contact: Barbara Aguilar - 304-633-9596



A 100 YEAR Anniversary of our church's laying of the cornerstone to begin the construction of First Christian Church. COME AND CELEBRATE WITH US AT FIRST CHRISTIAN CHURCH to give God glory for what He has done to build

### heard the words nobody ploding. I had to be by the expressions on ever wants to hear. strong for her because I our faces. I called a When the cancer doctor could see the shock and few people to let them put a comforting hand fear in her eyes, in the know what we found

drew Adkins 1:30-3 p.m. - Alabaster the Do-Gooders 3:30-5 p.m. - The Car-1:30-3 p.m. - The Boat- penter Ants 5:30-7 p.m. - Matt Mull- Jones ins & The Bringdowns 7:30-9 p.m. Jonben Slate Sunday 11:30 a.m.-1 p.m. - Long Point String Band 1-2:30pm The Parachute Wixx

11:30 a.m.-1 p.m. - An- Brigade

2:30-4pm Aaron Beam & ence 3-5:30 p.m. - Briana

**RIVERTOWN STAGE** Friday 12-1 p.m. - Aristotle

1-2 p.m. - Clinton Scott 2-3 p.m. - Matt Deal 3-4 p.m. - Randy Gilkey Saturday

### 12-1:30 p.m. - Ginger Carden

1:30-3 p.m. - Chloe Flor- hearts

### Atwell 5:30-7 p.m. - OPEN 7-8:30 p.m. - Whiskey & Wine

Sunday

12-1:30 p.m. - Corey Lee McQuade 1:30-3 p.m. - Jonah

3-4:30 p.m. - Drew Shin-

### Capito announces congressionally directed spending

Music lineup for 2023 Hinton Railroad Days

### award for Weirton water treatment upgrades

D.C. (Hinton News) – Senator Capito. U.S. Senator Shelley Moore Capito (R-W. opment taking place in through my role on the tails listed below: Va.), Ranking Member Weirton is creating jobs Senate Appropriations • \$22,470,000 EPA of the Senate Environ- and growing the econ- Committee." ment and Public Works omy. I have seen this (EPW) Committee and growth firsthand and I wishes to express its increase the city's a member of the Sen- am thrilled to see the sincere gratitude to Senate Committee, announced cated for reach the city," gent efforts in securing funding from the U.S. Ranking Member Capito funding which makes it Environmental Protec- said. "This funding will possible to double our tion Agency (EPA) to the double the city's water water plant capacity. City of Weirton, W.Va., system treatment capac- With this important infor their water treat- ity, allowing expansion frastructure improvement capacity project. of services for residents ment Weirton now has This awardwas secured and current and future great opportunities for through a Congressio- redevelopment. I will future growth," A.D. nally Directed Spending continue

WASHINGTON, (CDS) request made by investments like this - Weirton Utilities Direc-

Appropriations critical resources I advo- ator Capito for her dilisupporting "Butch"

which have a direct ben- tor, said. "The economic devel- efit for West Virginia -

"The City of Weirton of Weirton, W.Va. to Mastrantoni,

Individual award de-

CDS award to the City water system treatment capacity from 4 million gallons per day (MGD) to 8 MGD to allow for growth and economic development.



**SUNDAY, OCTOBER 15TH** 

9:30 A.M. - Meet and Greet (coffee & donuts)

10:00 A.M- Morning Service (Guest Speakers- Dr. Jerry Beasley; John Witt & Paul Zutaut) Special Singing – Cousins 4 (Susan Ames Osborne, Mary Pat Ames Duncan, Jane Tyree Lilly and Terri Tyree Meador); and Chad and Megan Meador

11:00 A.M. – Morning Service (Guest Speakers – Glen Dudding and Eddie Via) Special Singing - Robin Hatcher & Maddie; and Kenny and Kelly Brogan & Kynlee

Lunch will be served following service.



At Greystone they have nurses on duty 24hours a day, 7-days a week and they'll monitor her health and provide appropriate levels of care for each stage she goes through.

Let us help you. **Call Chauntelle** at (304) 860-0233.



Beaver (Beckley), WV 25813 www.greystonebeaver.com

